

An agency of the Government of Ontario



Un organisme du gouvernement de l'Ontario

This document was retrieved from the Ontario Heritage Act Register, which is accessible through the website of the Ontario Heritage Trust at **www.heritagetrust.on.ca**.

Ce document est tiré du registre aux fins de la *Loi sur le patrimoine de l'Ontario,* accessible à partir du site Web de la Fiducie du patrimoine ontarien sur **www.heritagetrust.on.ca**.

# Downtown Lindsay



Final report: June 2017

# Heritage Conservation District Plan

**Prepared for:** City of Kawartha Lakes

Prepared by:

Bray Heritage with Letourneau Heritage Consulting Inc. Baird Sampson Neuert Architects

## TABLE OF CONTENTS

1. Users' Guide	1
Frequently Asked Questions About District Designation	1
PART A: Conserving and Enhancing District Character	4
1: Introduction	5
1.1 What is a Heritage Conservation District?	5
1.2 Contents of a Heritage Conservation District Plan	6
1.3 District Planning Process and Mandate	10
1.4 Benefits of Designation	11

# PART B: Conservation Goals, Objectives and Policies......15

2: Statement of Objectives	6
2.1 Rationale for Designation	
2.2 Summary Statment of District's Cultural Heritage Value or Interest	
2.3 Description of Heritage Attributes	
2.4 District Boundary	
2.5 Desigation Goals and Objectives	
2.6 Conservation and Development Policies	

PART C: Conservation and Development Guidelines	34
3.1 Introduction	
3.2 Guiding Principles	
3.3 Applying the Guidelines	

4. Conservation Guidelines for Contributing Properties	4.	Conservation Guidelines for Contributing Properties		38
--	----	---	--	----

4.1 Introduction	38
4.2 Steps in the Conservation Process	43
4.3 Maintenance	44
4.4 Guidelines for Maintenance	46

5. Conservation Guidelines for Building Alterations and Additions	53
5.1 Introduction	53
5.2 General Practices for Alterations and Additions	
5.3 Specific Guidelines for Alterations to Contributing Buildings	
5.4 Specific Guidelines for Alterations/Additions to Non-contributing Properties	

6. Guidelines for New Construction/Infill	58
6.1 General	
6.2 Massing	
6.3 Roofs	
6.4 Windows	
6.5 Cladding	
6.6 Porches, Verandahs and Balconies	
6.7 Signage	

7. Guidelines for Streetscapes and the Public Realm6	5
7.1 Introduction	
7.2 Streetscapes	

PART D: Implementation Process	
8. Heritage Management	70
8.1 Introduction	70
8.2 Heritage Permit Applications	70
8.3 Municipal Authority for Requiring an "Application for Alteration under the Ontario Herita	ge Act"70

APPENDICES	
A. Monitoring the Plan's Effectiveness	
B. Risk Management Strategies	
C. Incentive Programs	
D. Consultation Process	

# Users' guide

(This does not constitute part of the District Plan.)

# Frequently Asked Questions About District Designation

## What is a Heritage Conservation District?

It is an area of special character, combining buildings, landscape features, and their settings that, together, make up a district that has an identifiably distinct "sense of place". Cultural heritage resources within an HCD can include buildings, structures, cultural landscapes, and sites of archaeological potential as well as intangible resources, such as associations with historical events and traditional activities. The Ontario Heritage Act is legislation allowing district designation and codifying an area's "heritage character" in order to protect the elements that define its character.

# Why was the Downtown Lindsay Area selected for study as a Heritage Conservation District?

Containing one of the highest concentrations of historic buildings and cultural landscapes in the City of Kawartha Lakes, and one of the highest in Lindsay, the downtown core has been identified as a priority for conservation in the City's Heritage Master Plan. The City of Kawartha Lakes Official Plan identifies this area as a priority for conservation, and other City policies promoting sustainability, cultural planning and tourism all support this goal.

## How would District designation impact residents?

Designation allows the City to manage change within the District in ways that will conserve and enhance District character. Designation also celebrates what is special about the District, building community pride and encouraging compatible improvements to both public and private properties. Proposed changes of a major sort are regulated by the City, using guidelines produced as part of the District Plan.

## How does District designation affect changes to my property?

Designation entails a municipal requirement for a heritage permit for any significant change to the public face of your property (i.e. front, sides and roof, but usually not the rear). Routine maintenance is not affected, and professional heritage planning staff work with property owners to provide advice on compatible alterations, using guidelines in the District Plan.

#### Will the value of my property change?

Studies in Canada and the United States have shown that property values in Heritage Conservation Districts either stay the same or increase.

#### What are the next steps, and how do I get involved?

To learn more about the Plan, contact the City's Economic Development Officer – Arts, Culture and Heritage dsoule@city.kawarthalakes.on.ca T (705) 324-9411 x 1498.

#### How do I Use This Plan?

This document is intended to be used by the general public, agents of applicants, and consultants, as well as by City staff. It contains the information required by the Province of Ontario for the preparation of Heritage Conservation District Plans, as laid out in the Ontario Heritage Act and described in the Ministry of Tourism, Culture and Sport's Ontario Heritage Tool Kit.

The Plan has four main sections and appendices:

- Part A: Conserving and Enhancing District Character, which describes the reasons for designation, the heritage attributes, conservation goals and objectives, and shows the District boundary;
- Part B: Conservation Goals, Objectives, and Policies, which describes the context for, and content of, mandatory conservation policies;
- Part C: Conservation and Development Guidelines, which provides discretionary guidelines, the latter offering detailed advice for the conservation of buildings and landscapes within the District and establishing criteria to evaluate any changes, including new construction; and
- Part D: Implementation Process, which sets out the process for regulating change in the Districts, including heritage permit applications.

Appendices, which do not form part of the District Plan, include an inventory and evaluation of District properties (separate document), recommendations to help municipal staff in implementing the Plan, including future changes to the City's heritage planning policies and procedures, and a record of public consultation. The Plan should be read as a whole, however, each section is a discrete document, and the guidelines can be referred to individually. So, for example, if you wish to find advice on what actions require a heritage permit, you can refer directly to that section. Similarly, if you seek advice on how best to undertake an alteration to a heritage building, that section can be referred to directly. Use the table of contents to find the section you need.

# PART A: Conserving and Enhancing District Character



# 1. Introduction

# 1.1 What is a Heritage Conservation District?

A Heritage Conservation District (HCD) is a distinctive urban setting that has significant historical value. Its special character is often a function of the age of its structures, the history of its occupation, and the land uses it contains. The boundaries may be sharply defined, as along a waterfront, or blurry, as in mixed use areas. The Provincial Ministry of Tourism, Culture and Sport, (the Ministry of Culture) the agency responsible for heritage planning, defines districts broadly, from a group of buildings to entire settlements. The key is that the defined area has "a concentration of heritage resources with special character or historical association that distinguishes it from its surroundings" (Ontario Heritage Tool Kit, Heritage Conservation Districts, 5).

As described in greater detail in the Downtown Lindsay Heritage Conservation District Study, this area contains the main concentration of historic commercial and institutional buildings in the City and is the heart of downtown Lindsay. It is primarily for these reasons that the area should be designated as a Heritage Conservation District.

Heritage districts are not new: they have been widely used in Britain and Europe since the end of WWII, in the United States since the 1950s, and in Canada since the 1970s. They have proven to be effective ways of conserving and enhancing special places while supporting the everyday lives of residents and visitors.

The Tool Kit (op. cit., 10) goes on to describe the common characteristics of heritage districts. They are:

- "A concentration of heritage resources" (buildings, sites, structures, landscapes, archaeological sites) that have some common link for reasons of use, aesthetics, socio-cultural or historical association;
- "A framework of structured elements" that provide edges, such as major routes, shorelines, landforms, or land uses;
- "A sense of visual coherence" that is expressed in built form or streetscapes, and;
- "A distinctiveness", whether tangible or not, that makes the district recognizably different from its surroundings.

The intent is to establish a Heritage Conservation District that conserves and enhances the heritage character of downtown Lindsay and the City as a whole. As one of the first Heritage Conservation Districts to be designated in the City of Kawartha Lakes, the Plan should serve as a prototype for similar designation processes that the City intends to undertake for other areas of the municipality.

# 1.2 Contents of a Heritage Conservation District Plan

Any Conservation District Plan must comply with Subsection 41.1(5) of the Ontario Heritage Act, and must include the following:

- i. A statement of objectives to be achieved in designating the area as a heritage conservation district;
- ii. A statement explaining the cultural heritage value or interest of the heritage conservation district;
- iii. A description of the heritage attributes of the heritage conservation district and of the properties in the district;
- Policy statements, guidelines and procedures for achieving the stated objectives and managing change in the heritage conservation district; and
- v. A description of the alterations or classes of alterations that are minor in nature and that the owner of the property in the heritage conservation district may carry out or permit to be carried out on any part of the property, other than the interior of any structure or building on the property, without obtaining a permit under section 42.2005,c.6,s.31."

**Policies** have been developed to govern the conservation of contributing resources and the heritage attributes of Downtown Lindsay Heritage Conservation District. These policies set the direction for change management. It is not the intent of these policies to stop or freeze change, but to appropriately manage change in a manner that is consistent with the cultural heritage values of the Downtown Lindsay Heritage Conservation District.

To support these policies, **guidelines** have been developed to articulate suggested actions or recommendations. These are more discretionary in use, but should be considered directional. The guidelines were created to fit a wide range of situations, but exhaustive guidelines are not possible considering the range of possible circumstances. Guidelines should be applied as appropriate. Adherence to the guidelines of the Downtown Lindsay Heritage Conservation District is not compulsory, but is recommended.

Also found within Heritage Conservation Plans are specific **terms** to describe cultural heritage resources and the actions used to conserve them. Knowing exactly what is being affected by District designation is important, and defining these elements is a key part of the policies and guidelines. There are several terms that recur. Some have meanings that are determined by federal or Provincial legislation, while others are municipally defined or defined in the context of this Plan. Notwithstanding the definitions below, however, in the event of a conflict between the definition here and a definition provided by federal or Provincial legislation or policy, particularly in cases where such policies are periodically updated, the most current legislative version of policy definition shall apply.

**Adjacent:** means those lands adjoining a property on the Heritage Register or lands that are directly across from and near to a property on the Heritage Register and separated by land used as a private or public road, highway, street, lane, trail, right-of-way, walkway, greenspace, park and/or easement, or an intersection of any these; whole location has the potential to have an impact on a property on the Heritage Register; or as otherwise defined in a Heritage Conservation District Plan adopted by by-law (By-law 2017-098).

Alteration: whereas in the Ontario Heritage Act this term means any "change in any manner and includes to restore, renovate, repair or disturb", in the context of this Plan, the Official Plan definition prevails: "any change to a property on the Heritage Register in any manner including its restoration, renovation, repair or disturbance, or a change, demolition or removal of an adjacent property that may impact the heritage attributes of a property, district or designated feature on the Heritage Register" (By-law 2017-098). Within the context of this Plan, an "addition" is a type of alteration involving physical enlargement of the built form of a property. A minor alteration is one that would not require a building permit, whereas a "substantive change" type of alteration would be one that would also require a building permit.

**Compatible**: development that is capable of existing in harmony with, and that will not have an undue physical or functional adverse impact on, existing or proposed development in the area, or pose an unacceptable risk to environmental or human health. For the purposes of this HCD Plan, the Plan policies and guidelines constitute the criteria described in the above definition.

**Conservation**: all actions or processes that are aimed at safeguarding the character defining elements ["heritage attributes" in the Ontario legislation] of a cultural (heritage) resource so as to retain its heritage value and extend its physical life. This may involve "*Preservation*," "*Rehabilitation*," "*Restoration*," or a combination of these actions or processes. Reconstruction or reconstitution

of a disappeared cultural resource, except in the circumstances described in policy 2.6.7 (i), is not considered conservation and is therefore not addressed in this document.

**Contributing properties:** are properties that contain buildings and landscapes that support the character of the District, as defined in the District Plan, through compatible design, historical associations and physical or visual links to their surroundings. They also help define area character if they are well-preserved examples of earlier periods or are a landmark.

As part of the research for this HCD Plan, this definition has been further refined into 2 sub-categories, as follows:

- Contributing Historical includes all existing pre-WWII properties within the HCD
- Contributing Contemporary includes all existing post-WWII properties that are designed in ways that have regard for the heritage attributes of the District in terms of materials, massing, architectural design and detailing

• Note: surface parking lots are included within contributing properties (See the plan in Section 2.5.1, below, for mapping of contributing and non-contributing properties)

**Cultural heritage resource:** "...cultural heritage is not just about the past – it is about the places, spaces and stories we value today that we want to build on for the future.....Cultural heritage resources can take many forms – museum, archive and library collections; buildings and monuments; streetscapes and landscapes; bridges and railway stations; cemeteries; archaeological sites; artifacts; document and photographs; stories and folktales; traditional arts, crafts and skills." This term is defined in several sources, for example, in the Province of Ontario's introductory guide to conservation of heritage (Identify, Protect, Promote: Strengthening Ontario's Heritage; An introductory guide to identifying, protecting and promoting the heritage of our communities, p.2).

**Enhance**: In the context of this Plan, "enhance" is taken to mean "to heighten the character of a building and its surroundings, in ways relating to the heritage attributes of the property as well as of the sub-area in which it is located". **Heritage attribute definitions**: The Province has provided two possible definitions that should be utilized according to the context in which they are being applied.

**Heritage attribute**: means in relation to real property, and to the buildings and structures on the real property, the attributes of the property, buildings and structures that contribute to their cultural heritage value or interest (Ontario Heritage Act).

**Heritage attribute**: means the principal features or elements that contribute to a protected heritage property's cultural heritage value or interest, and may include the property's built or manufactured elements, as well as natural landforms, vegetation, water features, and its visual setting (including significant views or vistas to or from a protected heritage property). (Provincial Policy Statement, 2014, P. 43).

**Maintenance**: Routine, cyclical, non-destructive actions, necessary to slow the deterioration of Contributing Heritage Properties, including the following: periodical inspection, property cleanup; gardening and repair of landscape features; replacement of broken glass in windows, minor exterior repairs, including replacement of individual asphalt shingles where there is little or no change in colour or design; repainting; re-pointing areas of brick or stone masonry or; caulking and weatherproofing; and any other work defined as maintenance in an individual designation by-law.

**Non-contributing properties**: are properties that disrupt the visual coherence of the District through incompatible treatment of elements such a building scale, massing, height, material, proportion and colour, elements that are otherwise found in the heritage properties in the Districts, as defined in the District Plans.

(See the plan in Section 2.5.1, below, for mapping of contributing and noncontributing properties)

**Preservation**: involves protecting, maintaining and stabilizing the existing form, material and integrity of a historic place, or of an individual component, while protecting its heritage value.

**Rehabilitation**: involves the sensitive adaptation of a historic place or individual component for a continuing or compatible contemporary use, while

protecting its heritage value. This is achieved through repairs, alterations and or additions.

**Restoration**: involves revealing, recovering or representing the state of a historic place or of an individual component, as it appeared at a particular period in its history, as accurately as possible, while protecting its heritage value.

## 1.3 District Planning Process and Mandate

Subsection 41.(1) of the Ontario Heritage Act enables municipal councils to designate all or part of the municipality as a Heritage Conservation District (HCD). As stated in the Provincial Ministry of Culture's "Ontario Heritage Tool Kit" for HCDs, "district designation enables the council of a municipality to manage and guide future change in the district, through adoption of a district plan with policies and guidelines for conservation, protection and enhancement of an area's special character. (p. 5)"

The current District Plan must be seen in the context of the designation process for such Plans. There are three basic steps: study; plan; and designation. The designation process often begins with a request to designate, originating from a municipal council or from the public, in consultation with its municipal heritage advisory committee. Once Council has authorized commencement of a study to determine if the area warrants designation, staff prepares a request for proposal, with detailed study goals and objectives based on the requirements of the Ontario Heritage Act, and proposes a study boundary.

The study phase begins with an assessment of the study area identified by the municipality. The study contains a history of the area's development and an inventory of its heritage resources (buildings, cultural landscapes, areas of archaeological potential), following guidelines that are found in the Ontario Heritage Tool Kit, and includes public consultation. The area's cultural heritage resources are then evaluated, using the Ontario Heritage Tool Kit's criteria. Assuming that the result of this evaluation is favourable, the next step is a recommendation for Council to authorize staff and the consultant to proceed with preparation of a District Plan containing policies, design guidelines and a regulatory process. Following public consultation, if the Plan is adopted by Council, designation by-laws are passed and, if there are no objections from the public, the District comes into effect. In this case, in addition to policy statements in the City's Official Plan and Heritage Master Plan, the mandate for designation arises from the issuance by the City of Kawartha Lakes of a proposal for heritage consulting services to prepare Heritage Conservation District Studies for Downtown Lindsay and the Oak Street neighbourhood in Fenelon Falls (RFP 2015-82-P). Bray Heritage, the team awarded the contract, completed the Study in 2016 and recommended that the City proceed with designation and provided a recommended district boundary. In September, 2016, Council approved the recommendation and authorized staff and the consulting team to proceed with preparation of District Plans. The District Plan in this case contains policies, guidelines and an approval process for implementing the Plan. Taken together, the District Study and the District Plan constitute the documents required for preparation of the by-law to designate the Downtown Lindsay area as a Heritage Conservation District under Part V of the Ontario Heritage Act.

# 1.4 Benefits of Designation

## **Promoting Civic Pride**

The "sense of place" generated by Downtown Lindsay is determined by the experience of being in and around its physical setting, that is, its buildings, streetscapes and parks. These "cultural heritage resources", to use the term found often used in heritage planning, are precious and deserve good stewardship. Numerous comments from both new and long-time residents support this. In response to these values, designation is a means by which local owners and tenants are able to express pride in their property and in the area as a whole: it is also a way of promoting public appreciation of local history.

## **Managing Change**

Changes brought about by downtown revitalization, as well as neglect or natural disaster, can have a negative impact on these settings and erode local identity. To counter these trends, district designation is one of the most effective heritage planning tools available to Ontario municipalities. While the *Planning Act* handles most of the land development issues, it makes little reference to matters of community identity and heritage. Except where individual properties have been designated under Part IV of the Ontario Heritage Act, Downtown Lindsay's cultural heritage resources are not fully protected by the current policies in the City's Official Plan or Zoning By-law. By contrast, the recently updated *Provincial Policy Statement* and *Ontario Heritage Act* put the onus on municipalities to conserve "significant" cultural heritage resources, and provide policy tools and procedural guidelines with which to do so. Designation of a district under Part V of the Ontario Heritage Act is the means by which a municipality puts these tools and guidelines to use, and fills the policy gap left by the *Planning Act*.

#### **Encouraging Compatible Growth**

Heritage conservation district designation is not necessarily, as the term may seem to imply, a device for preserving an existing setting. The main focus of district designation is *change management*. In recognizing the inevitability of change, designation can plan for its best course. Change in itself is the result of conscious action, in the case of renovation or new development, or inaction, in the case of deterioration by neglect. Downtowns can change for the worse, sometimes before people realize it is too late, when the "tipping point" has been reached, and the area's "carrying capacity" has been exceeded. A district designation can help identify these critical thresholds and provide policy tools to ensure that they are respected.

At the very least, designation can identify the types of changes that suit a District's character, and those that do not. Property owners get the information they need to make informed choices for improvements, and the municipality gets the guidelines and legislative mandate to regulate changes. In practice, change management in a Heritage Conservation District is seldom imposed from above but, rather, involves an ongoing discussion between property owners and City staff and heritage advisory committee, based on policies and guidelines found in the District Plan, as to what the best course of action will be.

There is public support for designation in Downtown Lindsay but there are also understandable concerns. Key issues are the degree of regulation imposed by designation (e.g. "will the municipality tell me what colour I can paint my front door?"), the cost of maintaining or upgrading older properties, and the mix of institutional and commercial land uses now present, and the potential effect on property values.

Regulation is something the Heritage Conservation District Plan addresses, and is influenced by comments from local residents and business owners. The degree of regulation is moderate and the process is overseen by trained heritage staff and volunteer members of a Council-appointed heritage advisory committee. The process is designed to be transparent and straightforward, and follows policies and guidelines that are based on widely accepted ways of dealing with older properties. As demonstrated in successful downtown HCDs in Port Perry, Collingwood, Cobourg and Port Hope, designation's benefits outweigh the minor inconveniences of an additional regulatory process. These heritage districts have maintained diversity and stabilized or improved property values, and local property owners and tenants have expressed high degrees of satisfaction with the results of designation. Although designation entails an additional level of municipal control over changes to property, it also helps stabilize areas, enhancing investment by reducing risk. And at a very basic level, one benefit of designation is often improved enforcement of existing property standards, an ongoing concern for residents and the municipality alike.

#### What works, what doesn't

Although designation as a Heritage Conservation District has been proven to provide many benefits to municipalities that have designated such areas, there are lessons that can be learned from designations in other communities. Foremost is the need to ensure that designation does not turn the proposed District into a place that caters primarily to tourists. This has been an ongoing problem in communities where a focus on promoting tourism has resulted in a downtown commercial area that is no longer a typical main street offering a wide variety of retail stores that meet the needs of local residents. By contrast, towns such as Perth and Cobourg have accommodated tourism while managing to retain and enhance the retail mix within their downtown HCDs. They did so by working closely with their Business Improvement Associations, Council and municipal economic development departments to balance local needs with those of visitors.

An important way to ensure that the District works for residents as well as visitors is to describe in the HCD Plan the heritage attributes of the District that are most important to local people. In Kingston, for example, it was the Market Square, a place that is shared by retail (farmers' market), recreation (skating), and civic gatherings (movies, concerts and various local events). That these activities also appeal to visitors is an additional benefit, not the main intent.

In addition, since Heritage Conservation Districts tend to be attractive to businesses, residents and visitors, they must also have good access, parking and circulation. The Downtown Lindsay Heritage Conservation District includes the core of Lindsay's downtown and already provides large areas of surface parking and good access. However, as demand increases, there will need to be plans that provide sufficient parking and access while conserving and enhancing the heritage attributes of the District. Anticipating the increased demand for parking and an attractive public realm are important aspects of planning for the future of the District and its surrounding area.

# PART B: Conservation Goals, Objectives And Policies



# 2. Statement of Objectives

## 2.1 Rationale for Designation

It should be made clear that designation does not entail freezing the district in time. Rather, designation is a form of change management that allows communities to control the rate and type of change within the district. With this definition in mind, the rationale for designation can be summarized as follows:

- The Downtown Lindsay study area is a discrete district with significant heritage character in the form of built heritage resources, cultural heritage landscapes, and associations with important people and events in the municipality's history.
- The inventory and evaluation of the study area have shown that these cultural heritage resources merit conservation.
- The area shows evidence of the major stages of its evolution.
- Provincial planning policies require conservation of significant cultural heritage resources.
- The area has potential for intensification and redevelopment that could affect the cultural heritage resources.
- The downtown is a popular tourist destination and designation would support its conservation goals and ongoing economic viability.
- District designation has proven to be the best policy tool available to Ontario municipalities for meeting their conservation goals and objectives.

# 2.2 Summary Statement of District's Cultural Heritage Value or Interest

The Downtown Lindsay study area offers a capsule history of the town. Within it is evidence of the original townsite plan and the land uses that were developed as the town matured. Along Kent Street, itself distinctive because of its width, concentration of 19<sup>th</sup> and early 20<sup>th</sup> century buildings and terminal vista, are components of military, rail, commercial and institutional history. The street names echo the titled aristocracy and royalty of the early British Empire. The area is the cultural, economic and political hub of Lindsay and, to some extent, of the City of Kawartha Lakes and beyond.

The area's heritage value lies both in its collection of individually important properties and in its combination of these resources within a compact urban form. The area has value because of properties that represent key stages of the town's development, because the area is relatively unchanged, homogeneous and intact, and because it offers examples of some of the best buildings and commercial and institutional streetscapes in Lindsay. Overall, the study area's heritage value lies in its collection of significant heritage properties and in its concentration of material and associative cultural heritage resources that are integral to the town's identity.

# 2.3 Description of Heritage Attributes

- Architecture that generally follows a common 2-3 storey brick vernacular commercial style, predominantly Italianate Revival with some Second Empire and eclectic styles;
- The largely uniform massing, setback and bay widths of many buildings;
- Architectural details at cornices, window surrounds and ground floor entrances and display windows on many buildings;
- Public open spaces that are concentrated at Queen's Square and the civic complex (with the addition of the closed portion of Victoria Street on market days);
- Overall spatial pattern/boundary features of a mixed use main street bookended by public land uses (Armoury and Academy Theatre);
- Vegetation pattern of ornamental tree, shrub and perennial/annual plantings in Queen's Park and the civic complex grounds, with the formal planting along the central median on Victoria Street as an added element;
- Historical association with the town's origins and, especially, the rebuilding of the downtown following the 1860s fire;
- Landmarks that include the Armoury/Queen's Square/civic complex at one end and the Academy Theatre block at the other; and
- Historic views east to the Academy Theatre block and west to the Armoury and up the hill; keyhole views to and from the street via walkways to the rear yards and laneways.

# 2.4 District Boundary

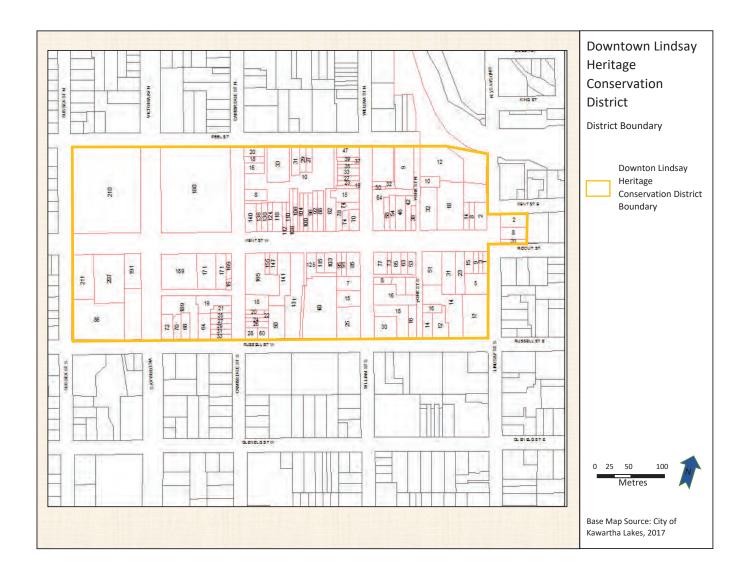
As a point of departure, the Provincial Tool Kit outlines criteria for determining a boundary. They include:

- Historic factors
- Visual factors
- Physical features
- Legal or planning factors

The recommended boundary addresses the Provincial criteria for boundary delineation as follows:

- Historic factors: incorporates the key physical components that represent the District's evolution;
- Visual factors: includes the key architectural styles and elements, landscapes and view corridors;
- Physical factors: uses major changes in land use, topography and building type to define its edges; and
- Legal or planning factors: follows the general boundaries of the original townsite subdivision and is confined to lands owned municipally or in private hands.

The recommended boundary meets the goals set out by the City in the RFP while addressing comments from local residents and reflecting the results of research undertaken during this Study. It also allows the policies and guidelines of the Heritage Conservation District Plan to prevail when applied to the rear portions of the properties flanking the streets within the study area. Development behind the buildings lining the streets within the boundary will be subject to the policies and guidelines of this Plan as they apply to the conservation of the heritage attributes of the District.



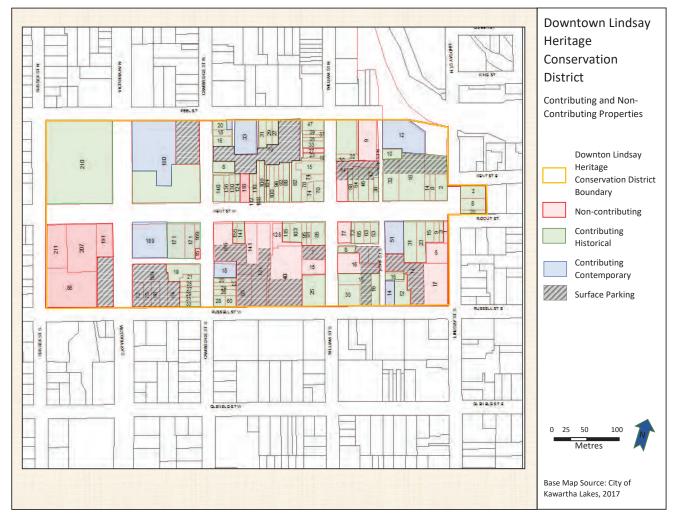
# 2.5 Designation Goals and Objectives

Section 41.1 (5) of the Ontario Heritage Act requires an HCD Plan to include a statement of objectives, a statement of cultural heritage value, a description of the heritage attributes of the HCD, policy statements and guidelines. The Plan must also contain procedures for achieving the objectives of the Plan and managing change, as well as describing the types of alterations that are minor in nature and can be undertaken without a permit.

The following goals and objectives provide a framework for the ongoing conservation of the District's material heritage resources, including built heritage resources, cultural heritage landscapes, and areas of archaeological potential, as well as non-material resources, such as historical associations and the mixed-use character of the district. They are integral to the planning policies and design guidelines provided by this Heritage Conservation District Plan and set out what is to be accomplished by District designation. These Plans also include specific objectives for the major components of the District.

The overall policy objectives for conservation and development in the proposed District are:

- To acknowledge and protect the cultural heritage value of Downtown Lindsay;
- To ensure the long-term conservation and management of contributing resources in Downtown Lindsay, including protected heritage properties, built heritage resources, cultural heritage landscapes, views, and historical associations;
- To establish a planning process that takes a "change management" approach for cultural heritage conservation;
- Providing guidance for ongoing maintenance and change so that the heritage attributes of the District are retained and, whenever possible, enhanced;
- Encouraging community awareness of, and support for, conservation of the District's heritage values and attributes and for heritage conservation best practices;
- To provide policies, guidelines and associated regulatory procedures that will serve to guide change in ways that conserve and enhance the heritage attributes of the District; and
- To promote an increased awareness of heritage value in the District.



## 2.5.1 Contributing Properties

Cultural heritage resources (contributing properties) will be conserved and protected from inappropriate changes or demolition by:

- Retaining and conserving contributing properties in the District;
- Fostering continuing use of contributing built heritage resources and cultural landscapes;
- Using the provisions of the Ontario Heritage Act and Planning Act to control the demolition or removal of contributing properties (including buildings or structures);

- Fostering collaboration on conservation matters between the City and other agencies responsible for heritage resources, such as the Ontario Heritage Trust, Infrastructure Ontario, Parks Canada/Trent-Severn Waterway;
- Pursuing all measures available to the municipality to prevent demolition or removal of contributing buildings or structures;
- Conserving buildings or structures on contributing properties by using the accepted principles and standards for heritage conservation, as outlined in these Plans;
- Encouraging retention and restoration of original features of buildings on contributing properties, based on archival and pictorial evidence and the assessment provided in the District Study and, where feasible, to remove incompatible past alterations made to such buildings;
- Encouraging property owners to maintain the exteriors of buildings on contributing properties to prevent deterioration as well as damage from fire or the elements; and
- Providing additional protection to significant heritage resources within the District: to do so, Council shall maintain the individual designations for properties under Part IV of the Ontario Heritage Act, and shall consider designating other significant heritage resources such as buildings (including interior elements), structures, and cultural landscapes, as identified by further study.

#### 2.5.2 Landscapes/Streetscapes

The visual, contextual and functional character of the Downtown Lindsay streetscapes and public realm will be maintained and enhanced by:

- Retaining and conserving existing street trees and instituting an ongoing program of street tree replacement, in consultation with City staff and the utility companies;
- Preserving the existing pattern of blocks, streets, and lanes for the area;
- Encouraging property owners to retain and conserve existing trees on private property;
- Conserving and enhancing existing parks and public open space;
- Ensuring conservation of landmarks, especially public buildings;
- Preserving views along existing streets of landscape and built features, especially views down to the river and down Kent Street in both directions; and
- Ensuring that municipal improvements to public infrastructure in the District's public realm, such as upgrades to public utilities, roadways

and sidewalks, conserve the heritage character of the Districts as defined in this Plan.

## 2.5.3 Land Use

The ground floor commercial with residential above and low-medium density character of the Downtown Lindsay HCD will be conserved by:

- Encouraging alterations and new infill that is compatible with the arrangement, scale, architectural styles and materials that constitute the District's heritage character;
- Encouraging replacement of properties containing non-contributing buildings or structures with compatible new development;
- For properties designated undersection 29 Part IV of the Ontario Heritage Act, ensuring that the highest standard of heritage conservation practice is applied; and
- For adjacent properties to the HCD boundary, applying the Cultural Heritage and Archaeology Policy (Policy 2.6.3 of the current Provincial Policy Statement) whenever there is an application for site alteration or development on lands adjacent to the District.

## 2.5.4 Regulatory Process, Community and Economic Benefit

The regulatory process for managing the HCD will be clear, objective and efficient and will realize community and economic benefit from the conservation and interpretation of the District by:

- Providing an application for alteration process that is easy for the public to use and can be undertaken by City staff and Municipal Heritage Committee;
- Clearly identifying the types of alterations that do and do not require an application for alteration;
- Fostering understanding, appreciation and pride in the District amongst local residents and the community at large;
- Using interpretation, programming and public education to promote conservation values for future generations;
- Offering assistance and, where feasible, financial or other incentives, to property owners within the HCD in the conservation of their properties; and
- Interpreting and promoting the heritage character of the HCD in order to foster cultural tourism, provided that such initiatives do not negatively impact the heritage attributes of the District, as identified in these Plans.

## 2.6 Conservation and Development Policies

The City can use a variety of heritage policy tools to foster heritage conservation and compatible development in the HCD. These include the policies of the Provincial Policy Statement as they affect cultural heritage resources, the heritage policies of the City of Kawartha Lakes Official Plan (or other applicable Official Plans), Secondary Plans, Zoning by-law and related policies (Heritage Master Plan, Cultural Plan) as well as the Heritage Conservation District Plan. Other legislative tools are found in the Municipal Act as well as in the City's own demolition control by-law, and property standards by-laws. Site Plan Control provisions apply to some forms of development in Heritage Districts, while all construction must meet the provisions of the Ontario Building Code, which has been progressively updated over the years to take into account the special conditions found in older structures (e.g. AODA, fire and life safety). Finally, there are easements and covenants, held by the municipality or the Ontario Heritage Trust, which can be applied to properties within the District. Of these tools, Site Plan Control is an especially good means of controlling exterior changes to properties, such as building and landscape elements.

From this summary, it is clear that the Ontario Heritage Act and the Planning Act are powerful policy tools on their own. However, when used in combination, they provide the City with an enhanced approach to managing conservation and new development within the Heritage Conservation District.

In order to meet the goals and objectives of this HCD Plan, specific policies are to be followed by the City in regulating changes within the District. The policies are in several categories, each addressing a specific issue affecting the evolution of the District:

- District as a whole
- Landscape/streetscape
- Contributing buildings
- Regulatory process, community and economic benefit

Guidelines providing ways to address these policies are found in Sections 3-7, below.

## 2.6.1 General Policies

## ONTARIO HERITAGE ACT

## 1.1 Conflict

Potential conflicts or inconsistencies may arise within the planning framework where existing policy does not conform to the objectives of the Heritage Conservation District Plan. In situations of disagreement between the Heritage Conservation District Plan and municipal policy, the Heritage Conservation District Plan shall prevail to the extent of the conflict.

Subsection 41.2(1) of the Ontario Heritage Act bestows priority of the provisions of a Heritage Conservation District Plan over public works and other municipal bylaws:

- Despite any other general or special Act, if a Heritage Conservation District Plan is in effect in a Municipality, the Council of the Municipality shall not,
  - (a) Carry out any public work in the Heritage Conservation District that is contrary to the objectives set out in the Heritage Conservation District Plan; or
  - (b) Pass a by-law for any purpose that is contrary to the objectives set out in the Heritage Conservation District Plan. 2005, c.6, s.31.

## 1.2 Contravention of the Ontario Heritage Act

Contravention of the Ontario Heritage Act is a Provincial offence. Illegal demolition in contravention of the Ontario Heritage Act is subject to a fine of up to \$1,000,000. Under Section 69.5.1 of the Ontario Heritage Act, in addition to any other penalties, the City of Kawartha Lakes or the Minister of Tourism, Culture and Sport may restore an illegally demolished protected heritage resource as nearly as possible to its previous condition and may recover the cost of the restoration from the property owner.

## 1.3 Part IV Designation within a Heritage Conservation District

A property that is individually designated (pursuant to Part IV of the Ontario Heritage Act) may be included within the boundaries of a Heritage Conservation District. For these "doubly designated" properties, the highest standard of conservation shall apply in the event of a conflict between the heritage attributes identified within a Part IV designation bylaw or the policies and guidelines of the Heritage Conservation District Plan with respect to any alterations of the property or demolition or removal of buildings or structures on the property.

#### 1.3.1 Part IV Designation Policy

a) The policies and guidelines of the Heritage Conservation District Plan are applicable to all properties designated under Part IV of the Ontario Heritage Act that are located within the Heritage Conservation District. The highest standard of conservation shall prevail in the extent of a conflict between the Part IV designation bylaw and the Heritage Conservation District Plan.

#### HERITAGE CONSERVATION EASEMENTS

#### 1.4 Heritage Conservation Easements in an HCD

Properties protected by a Heritage Conservation Easement can be included within the boundaries of a Heritage Conservation District. For these "doubly designated" properties, the highest standard of conservation shall apply in the event of a conflict between the heritage attributes identified within a Heritage Conservation Easement or the policies and guidelines of the Heritage Conservation District Plan with respect to any alterations of the property or demolition or removal of buildings or structures on the designated property.

#### 1.4.1 Heritage Conservation Easement Policy

a) The policies and guidelines of the Heritage Conservation District Plan are applicable to all properties protected by a Heritage Conservation Easement. The highest standard of conservation shall prevail in the event of a conflict between the Heritage Conservation Easement and the Heritage Conservation District Plan.

### PLANNING ACT

#### 1.5 Planning Act Processes

Planning Act processes must ensure that any approvals are consistent with the heritage conservation district Plan and Guidelines. To this end:

- a) Any proposed Official Plan Amendment that may apply to the Heritage Conservation District must demonstrate that the cultural heritage value and the contributing resources of the Heritage Conservation District shall be conserved;
- b) Any proposed Zoning By-law Amendment that may apply to the Heritage Conservation District must demonstrate that the cultural heritage value and the contributing resources of Heritage Conservation District shall be conserved; and

c) When a Site Plan Application is received for lands within the Heritage Conservation District, the application must demonstrate that it is consistent with the Heritage Conservation District Plan.

#### 1.6 Severances and Minor Variances

The Committee of Adjustment has the responsibility to address applications for lot severances and minor variances. The Committee of Adjustment process is a mechanism for evaluating requested changes in property (lot severances, additions or lot line adjustments) and relief from zoning regulations (such as building setbacks, height, and parking) which are minor in scope, and ensuring that these changes are in keeping with the general intent of the City's Official Plan, Zoning By-law, and other applicable plans or policies.

Within the Heritage Conservation District, the following policies have been developed in the circumstance that severance becomes a possibility within or adjacent to the Heritage Conservation District.

#### 1.6.1 Severance and Minor Variance Policies

- a) The decision of the Committee of Adjustment shall be consistent with the policies and guidelines of the Heritage Conservation District Plan when reviewing applications within or adjacent to the Heritage Conservation District; and,
- b) A Heritage Impact Assessment may be required where there is potential for the application to impact an identified contributing resource or the heritage attributes of Heritage Conservation District to ensure that the application is in keeping with the Heritage Conservation District Plan.

#### 1.7 Building Permits

A Building Permit is required for any new structure that is larger than 10 square metres (108 square feet) consisting of a wall, roof and floor (or any of them), structures containing plumbing, and structures designated in the Ontario Building Code. As such, Building Permits are required for many interior renovation projects and additions as well as exterior and façade projects including porches, additions, structural alterations to doors or windows, decks, basement excavation, and chimney reconstruction for example. Building Permits shall continue to be required within the Heritage Conservation District. The Chief Building Official of the City should be involved in the review of Building Permit applications, including protected heritage resources within the Heritage Conservation District, to provide comments and determine any requirements for a Heritage Permit, if necessary.

#### 1.7.1 Building Permit Policies

- a) Obtaining a Heritage Permit does not negate the necessity of other permits required under other legislation (such as the Ontario Building Code or the Planning Act); and,
- b) Obtaining a permit under other legislation (such as the Ontario Building Code or the Planning Act) does not negate the requirement for obtaining a Heritage Permit.

#### 1.8 Consistency with other Acts and Legislation

a) The administration of the Ontarians with Disabilities Act, the Ontario Building Code, and related acts, codes, and regulations shall be undertaken in such a manner to permit alteration and conserving the heritage values and attributes of the District while still ensuring the health and safety of the public. Preference should be given to reversible interventions.

#### 1.9 Emergency Repairs

Extenuating circumstances, immediate or temporary repairs may be required to ensure the protection and conservation of an identified heritage attribute of a protected heritage resource are uncommon but do occur.

Extenuating circumstances are understood to be those situations where a failure to act immediately could result in the irreversible destruction or loss of a heritage attribute of a protected heritage resource and which are considered to be a health, safety or security issue by the Chief Building Official or the Fire Chief. Deferred maintenance shall not constitute an emergency situation or extenuating circumstance. All reasonable efforts should be made to ensure that protected heritage resource and its heritage attributes are not adversely impacted as the result of the immediate or temporary repairs undertaken, and can be appropriately restored at a time when permanent repairs are possible.

- a) In event of a circumstance requiring an immediate or temporary response to ensure the conservation of a identified heritage attribute of a protected heritage resource, the Director is authorized to provide Emergency Approval of the necessary works; and,
- b) Municipal Heritage Committee may be consulted on any Emergency Approval, at the Director's discretion.

## 2.6.2 District Policies

- a) The distinct heritage values and attributes of the Downtown Lindsay HCD, as defined in this District Plan, shall be conserved and/or enhanced.
- b) Where development is proposed adjacent to the boundaries of the HCD, the policies of Section 2.6.3 of the 2014 Provincial Policy Statement shall apply, and Council, through its Official Plan policies, may require a heritage impact assessment to be prepared by the proponent of any such development in order to assure that the heritage values and attributes of the HCD will be conserved.
- c) Ongoing monitoring of the effectiveness of the District Plan shall be undertaken by the City, as will the process of updating the inventory and evaluation of properties within the District. Monitoring and review processes shall have regard for the policies and guidelines of this District Plan.
- d) The City shall undertake a program of public education regarding designation, new development and the conservation process (e.g. topic-based workshops, in-house training sessions, attendance at heritage conferences and study tours), and shall provide training for staff and volunteers for implementing this Plan.
- e) The City shall work with representatives of Parks Canada whose properties abut the HCD to encourage works that support and, where possible, conform to the policies and guidelines of this Plan.
- f) The City will work with the local Conservation Authority to encourage works that support and, where possible, conform to the policies and guidelines of this Plan.
- g) Future amendments to the City Official Plan and Zoning By-law shall be in accordance with and shall implement the policies and guidelines of this Plan.
- h) Enforcement of the City's property Standard By-law (By-law 2016-12 as amended) shall be consistently undertaken by City staff within the District and shall, in addition to the standards found in that By-law, have regard for the guidelines found in this Plan.

## 2.6.3 Contributing Properties

- a) All alterations and conservation work requiring an application for alteration, as defined in the District Plan, shall be undertaken in accordance with the policies and guidelines of the District Plan.
- b) Council shall maintain the individual designations for properties under Section 29 Part IV of the Ontario Heritage Act, and shall consider designating other significant heritage properties, as identified through further study.
- c) Demolition of contributing properties, as defined in this Plan, shall not be permitted except as a last resort, and rehabilitation of the existing

structure will be encouraged. Where, by Council decision, buildings must be demolished for reasons of health and safety such as those due to fire, natural disaster or other reasons, any replacement structure shall be designed in accordance with the policies and guidelines of this District Plan.

d) Where a demolition has been approved by Council, the contributing resources shall be documented in written/photographic form, for deposition in the municipal archives, and consideration given to salvaging any materials, where possible, for reuse on site or on other properties within the District.

#### 2.6.4 Non-contributing Properties

- a) Proposed development of, or site alteration to, non-contributing resources shall be permitted provided that the proposed development or site alteration does not diminish or adversely impact contributing resources and the heritage attributes of the Heritage Conservation District.
- b) The conversion of non-contributing resources may be permitted, provided other municipal requirements are met and the proposed conversion does not require proposed development or site alteration that may result in adverse impacts on adjacent contributing resources or the heritage attributes of the Heritage Conservation District. The preparation of a Heritage Impact Assessment may be required, as determined by City heritage staff on a case-by-case basis.
- c) Demolition of non-contributing resources within the Heritage Conservation District shall be permitted. Obtaining a Demolition Permit shall be required.

#### 2.6.5 New Development

- a) New construction shall consider and respect the scale and massing of adjacent buildings, reflecting the base, middle and top of those buildings.
- b) New construction shall generally maintain front wall alignment with adjacent existing buildings' front walls.
- c) New construction shall respect the pattern of façade division by ensuring that the horizontal and vertical architectural elements are aligned with neighbouring buildings.
- d) New construction shall maintain the general height of adjacent buildings. New development within the District should be limited to 3 storeys along the street to ensure consistency with the existing heritage streetscape. Accordingly, the street frontage of new infill shall be no higher than the tallest existing building on the block. Additional height beyond this maximum may be permitted if set back from the cornice

line at a 45-degree angle to a maximum of 5 storeys, as an addition to an existing building or as a new building on property to the rear of existing buildings, and where there is no negative impact on the streetscape or any heritage attributes of cultural heritage resources.

- e) Proposed development or site alteration that is not sympathetic to contributing resources and the heritage attributes of the Heritage Conservation District and/or may result in a negative impact shall not be permitted.
- f) Council shall, through its approval process, prevent proposed developments or site alterations that detract or negatively impact contributing resources or the heritage attributes of the Heritage Conservation District.
- g) The replacement of non-contributing resources and/or structures or dwellings lost due to circumstances such as severe structural instability, fire, flood, or other catastrophic reasons shall be sympathetic, contextual, and respectful to contributing resources and the heritage attributes of the Heritage Conservation District. The replication of a lost structure or dwelling is not required; however, the replacement structure or dwelling shall conform to the guidelines of the Heritage Conservation District Plan.
- h) Guidelines, as outlined in this Heritage Conservation District Plan, should be used in the evaluation of Heritage Permits for new development. Proposed development or site alterations shall be consistent with the guidelines of the Heritage Conservation District Plan.
- i) When considering change or an alteration to a contributing resource, property owners are encouraged to consult with the City of Kawartha Lakes early in the design process in order to understand the objectives, policies, and guidelines of the Heritage Conservation District Plan as well as the resources available to them.
- i) The City shall consider strategies to facilitate conversion of upper storeys of existing buildings that have underutilized upper floors.
- k) The City shall encourage intensification on vacant or underused lots. Additions and new construction should be encouraged at the rear of existing buildings.

## 2.6.6 Landscapes/Streetscapes

- a) Proposed infill development shall be designed in accordance with the policies and guidelines of this Plan.
- b) Heritage attributes of landscapes and streetscapes, including parks and views, and landscape treatments in the private portions of the streetscapes, as defined in the District Plan, shall be conserved and enhanced following the policies and guidelines of this District Plan.

- c) Alterations to landscapes and streetscapes within the District shall be permitted, providing that such alterations conform to the policies and guidelines of this Plan and are compatible with the Streetscape and Façade Guidelines for downtown Lindsay (December 17, 2015).
- d) Lot consolidation and lot severance shall be considered subject to a Heritage Impact Statement being prepared to the satisfaction of the City of Kawartha Lakes that demonstrates that the proposed severance causes no negative impact on the heritage attributes of the HCD.
- e) Provision of parking and traffic management within the HCD shall be consistent with the policies and guidelines of this District Plan.
- f) All major public works undertaken within the HCD shall have regard for the policies and guidelines of this Plan. Conservation of mature tree canopies shall be conserved, in consultation with utility companies and City engineering and public works staff and a program of replacement planting of suitable canopy street trees shall be instituted in the HCD.

#### 2.6.7 Regulatory Process, Community and Economic Benefit

- a) Maintenance and minor alterations, as defined in the District Plan, shall be permitted on properties within the HCD.
- b) Major alterations and additions, as defined in the District Plan, shall require an application for alteration (heritage permit) and be subject to the approval process described in the District Plan.
- c) The City shall initiate public information programs, including topic-based workshops, walking tours and on-line resources, to assist property owners in conserving and enhancing their properties.
- d) The City shall continue to implement currently available financial incentives (e.g. tax relief and grants) and enhance them, where possible, to assist in conservation work on District properties.
- e) In instances where properties within the District are subject to a heritage conservation easement under Parts II or IV of the Ontario Heritage Act, or are identified by the Province and prescribed public bodies as provincial heritage property under the Standards and Guidelines for Conservation of Provincial Heritage Properties, or are properties protected under Federal legislation, in the event of a conflict between those protections and the policies and guidelines of this Plan, the highest standard of heritage conservation shall prevail.
- f) Enforcement of the City's Property Standards By-law (By-law 2016-12 as amended) shall be consistently undertaken by City staff within the HCD and shall have regard for the policies and guidelines of this Plan.

- g) Where a proposed change in the HCD has the potential to negatively impact the character of the HCD as defined in the Statement of Cultural Heritage Value, the City, through its Official Plan policies, shall require submission of a Heritage Impact Assessment.
- h) In accordance with Subsection 41.2(1) of the Ontario Heritage Act, in situations of disagreement between the Heritage Conservation District Plan and any other municipal policy, the Heritage Conservation District Plan shall prevail to the extent of the conflict.
- i) The City can use its authority under Section 69.5.1 of the Ontario Heritage Act to require the restoration of an illegally demolished protected heritage resource as similar as possible to its previous condition and may recover the cost of the restoration from the property owner.
- j) The decision of the City of Kawartha Lakes Committee of Adjustment or Planning Committee shall be consistent with the policies and guidelines of the Heritage Conservation District Plan when reviewing applications within or adjacent to the Heritage Conservation District;
- k) Obtaining a Heritage Permit will not negate the necessity of other permits required under other legislation (such as the Ontario Building Code or the Planning Act);
- Obtaining a permit under other legislation (such as the Ontario Building Code or the Planning Act) will not negate the requirement for obtaining a Heritage Permit.
- m) The administration of the Ontarians with Disabilities Act, the Ontario Building Code and related codes and regulations will be undertaken in such a manner to ensure the conservation of heritage attributes of contributing resources while still ensuring the health and safety of the public; and
- n) The conversion of contributing resources from a defined use within a Zoning By-law to a different use may be permitted provided that the proposed change does not adversely impact the cultural heritage value of contributing resources or the heritage attributes of the Heritage Conservation District and other applicable municipal requirements are met. The preparation of a Heritage Impact Assessment may be required.
- o) The City shall consider authorizing the use of municipal funds to initiate preparation of a Stage 1 archaeological assessment for the District.
- p) The City shall consider measures available under Provincial legislation and programs to provide relief to property owners for conservation work undertaken on private property within the District that is in accordance with the policies and guidelines of the District Plan.

# PART C: Conservation and Development Guidelines



### 3.1 Introduction

These guidelines are the means by which the District goals and objectives and policies described above are implemented in actual changes to the physical setting. They are intended to help downtown property owners and the municipality care for and enhance the best qualities - or heritage attributes - of the Districts. They are meant to support the good work already being done and to provide information and encouragement to improve work planned for the future.

Design guidelines are meant to encourage the types of renovation work that emphasizes the character of each property and of the District as a whole. The character statements and list of attributes (for each property, as found in the HCD Study inventory, and for the HCD as a whole, as defined in this HCD Plan) are the primary reference to guide any changes proposed to the District or to a property.

Guidelines for proposed changes in a Heritage District are needed because downtowns are in a constant state of flux, responding to changes in ownership and use, upgrades to urban infrastructure, and evolving economic conditions. Pressures for change come in many forms, from a desire to serve emerging markets to the need to repair and maintain an aging structure. In considering how to make changes, there is always the allure of the new and a tendency to take the existing setting for granted. In this context, the characteristics of the District that are valued by the community can be at risk. Poor planning, loss of buildings to fire or neglect (or disaster), and new infill that is out of character, all can degrade the District. Instead, the purpose of the District Plan is to ensure that property owners' first response to the need for change will be to choose building designs, materials and construction methods that are in harmony with the District's heritage attributes. Guidelines in the District Plan are the principal means of maintaining the Districts' integrity and achieving a balance between preservation and new development.

In an urban setting, managing change is all about context. Determining the best way to alter the existing setting requires an understanding of the qualities of the setting, from the nature of the buildings next door to the patterns evident in the streetscape and the character of the District as a whole.

### 3.2 Guiding Principles

A primary goal of designation is to keep and enhance the experience of daily life in the District. The primary way to accomplish this is to ensure that the best parts are maintained and that changes do not detract from the district character and, ideally, make the place better. Conservation is simply good stewardship of something the community values. It is a universal activity and, as such, is governed by universal principles.

The guidelines in this Plan are based on conservation "best practices" as used in Ontario, Canada and abroad. Key background documents that provide the basis for these guidelines include:

- Standards and Guidelines for the Conservation of Historic Places in Canada, Parks Canada, 2<sup>nd</sup> ed. 2010 (www.historicplaces.ca)
- Standards & Guidelines for Conservation of Provincial Heritage Properties, Ontario Ministry of Tourism, Culture and Sport, 2010 (www. mtc.gov.on.ca)
- Ontario Heritage Tool Kit, Ontario Ministry of Culture, 2006 (www.mtc. gov.on.ca)
- Well-Preserved: the Ontario Heritage Foundation's Manual of Principles and Practice for Architectural Conservation, Mark Fram, Boston Mills Press, 2003 (Third Edition)
- InfoSheets, Ontario Ministry of Culture (www.culture.gov.on.ca)
- UNESCO and International Council on Monuments & Sites (ICOMOS) Conventions and Charters

A commonly-used summary of universal best practices can be found in the Ontario Ministry of Tourism, Culture and Sport's "Eight Guiding Principles in the Conservation of Historic Properties", all of which emphasize respect for original/historic material:

- 1. Respect for Documentary Evidence (do not base alterations on conjecture)
- Respect for Original Location (avoid moving buildings unless there is no other way to conserve them)
- 3. Respect for Historic Material (repair/conserve rather than replace building materials and finishes, except where absolutely necessary)
- 4. Respect for Original Fabric (repair with like materials)
- 5. Respect for the Building's History (do not restore to one period at the expense of another period or periods)

- 6. *Reversibility* (alterations should allow a return to the property's original conditions)
- 7. Legibility (new work should be distinguishable from old)
- 8. *Maintenance* (with continuous care, future repair/restoration may not be necessary)

### 3.3 Applying the Guidelines

The next step for property owners is to prepare a strategy for undertaking the proposed work. The four key questions to be asked at each stage of consideration of a proposed alteration to property in the District are as follows:

- In what ways will the proposed alteration affect the overall character of the streetscape of the HCD?
- Is it possible to find ways to shape an alteration to maximize the extent to which it enhances the heritage character of the HCD?
- If the proposed intervention was commonly applied to other properties would the cumulative impact be in keeping with the overall character of the District?
- What will be the impact of the proposed alteration on the property's heritage attributes and those of its streetscape context?
- Is it possible to find ways to shape the proposed alteration to minimize that impact?

# 4. Conservation Guidelines for Contributing Properties

### 4.1 Introduction

#### General

The HCD boundary encompasses the downtown core, within which is a variety of building types. On Kent Street most are 2-3 storey commercial buildings with residential above ground floor retail, but some are entirely commercial and a few are institutional. On the side streets, some are house-form buildings converted to commercial use.

### **Commercial Character**

The majority of the buildings are commercial within the HCD, that is, they typically contain retail or office uses, although some also have residential units above. The majority of them date from the late 19<sup>th</sup> and early 20<sup>th</sup> centuries although there are examples of earlier and later structures from the mid-19<sup>th</sup> to the late 20<sup>th</sup> century. The majority of the existing buildings were constructed in the period between the 1870s and the 1920s that coincided with Lindsay's years of peak prosperity. The development pattern of two to three storey structures built to the street line was established at this time and has been followed since.

Not all of the structures from the boom years have survived. Several key structures were lost during the period following WWII, when car usage became commonplace. Parking lots and auto-related buildings replaced key structures at street corners, banks replaced former landmark structures with more mundane versions, and 20<sup>th</sup> century structures within the blocks were often single storey and had a horizontal emphasis, in contrast to the predominantly vertical massing of the existing buildings. Shopfronts were modernized with new materials, re-clad with larger areas of glass, and changed to have reorganized entrances and signage. Upper floors were converted to apartments or storage, covered over, or left vacant. The formerly coherent streetscape became somewhat less so. More recently, some property owners have reversed some of these alterations and restored their buildings to their former appearance, and some replacement structures have revived the design principles of the predominant pattern, interpreted in contemporary ways.

#### **Components of a Commercial Building's Facade**

Following the basic tenets of Classical architecture, 19<sup>th</sup> and early 20<sup>th</sup> century downtown buildings were made up of three basic components: a base, middle,

and top, arranged within a symmetrical composition. The lowest, street, level typically contained the retail shops and the building entrances, with large plate glass windows occupying approximately half the frontage and signage above and on the windows. The middle section typically had roughly 30% of the wall devoted to window openings and contained non-retail uses such as offices, meeting rooms and apartments. The upper section met the sky with building elements that were both functional and decorative. Each section was typically distinguished from the next by architectural elements such as sign boards, band courses and cornices, and these elements often aligned with those of neighbouring buildings, tying the streetscape together. While each building was distinct, it shared many characteristics with its neighbours. In Lindsay, these elements were composed within three main styles: Georgian; Italianate; and Second Empire (see <a href="http://www.ontarioarchitecture.com/">http://www.ontarioarchitecture.com/</a> Styles.html for an Ontario architectural styles glossary). Within these three main stylistic types, each of the three components of commercial buildings has specific elements that serve particular functions.

The street level is the storefront in which display of commercial goods is the primary use. Its base provides a solid visual underpinning to the building as well as protecting the facade from damage due to snow clearance and pedestrian traffic. The display windows above are important features of the facade and are often elaborately finished with metal or wood sash, trim and glazing bars. They draw the eye into the building interior, highlighting the goods within during store hours and in the evening, and are augmented by lettering on glass, displays and lighting. The main entrance is another key feature. Often recessed in order to provide additional window frontage as well as shelter, it draws customers into the shop. The void created by the recessed entrance adds visual interest to the street. Doors and door hardware were carefully chosen to signify quality and solidity, another way to attract custom. Above the display windows and entrance, signage is another key component. Signage is usually arrayed horizontally in a signboard below the cornice or entablature of the storefront which, in turn, often has decorative projections and ornamentation. The final features of storefront are pilasters, or protruding vertical elements framing the entranceway or marking divisions between bays, and awnings, which shelter customers and produce displayed outside as well as provide visual interest.

The upper two sections are further away from street level and thus are designed to be seen at a greater distance. The middle section usually contains less fine detail and features larger scale decorative elements, such as band courses or inset decorative brickwork. Window openings arranged at regular intervals typify this section. The upper section contains the cornice and roof and it is here that many of the most prominent details are found. A decorative treatment of the roofline completes the facade, making a dramatic outline against the sky and relating to similar treatments on adjacent buildings. Cornice details are often in wood, brick or pressed metal. Roofs are typically shallow monopitches sloping away from the street side, or flat.

#### **Conservation Issues for Commercial and Institutional Properties**

Because the front of the building is on public display, its condition is evident to passersby and any deterioration or alteration is easily seen. Roofline components are particularly vulnerable to the elements and need regular maintenance. Changes in architectural fashion have also resulted in the loss or covering up of such details. Removal of building elements not only decreases the building's visual appeal, it also removes some of the property's heritage value and degrades the streetscape. In some cases, however, later alterations of the original design may also have heritage value, so careful analysis of the building's evolution will indicate which elements from various periods merit conservation or restoration. Historic photographs, such as those found in the HCD Study, show how vibrant and varied the skyline of Lindsay's downtown was in the late 19<sup>th</sup> century, when most of the buildings were first constructed. Some of that detail is now missing or in poor repair. The guidelines in this Plan are intended to encourage property owners to make the extra effort to preserve such elements and, in some cases, restore those that are beyond repair or have been lost.

Starting at the building's grade level, the base of the shopfront is subject to constant wear and exposure to moisture and dirt: it needs regular inspection and maintenance. Display windows and their accompanying signage, awnings and lighting are also delicate and should be carefully repaired and/or restored. The entrance door, if original or a later alteration of heritage value, should be retained or a replacement chosen that complements the original facade. Since early signage is often replaced or covered, care should be taken to preserve or restore signboards and the cornice, entablature and pilasters that complete the storefront composition.

In the upper sections, windows should not be reduced in height (often to accommodate dropped ceilings in the interior) or blocked off, thus disrupting the facade composition. The cornice is often left to deteriorate or is removed because of the difficulty in getting access to it for maintenance and repair. Exposure to the elements hastens decay, as do poor protection from moisture penetration due to flashing failure, poor caulking, or inadequate roof drainage. But because the eye is drawn upward by the vertical emphasis of most commercial facades, a poorly maintained or missing roofline is a dramatic disappointment.

Institutional buildings are usually designed to stand alone, as landmarks, in contrast to commercial buildings, which are usually aligned side by side to form a consistent street edge along a block, or residential buildings, which are usually spaced more or less evenly along a tree-lined street. This is especially true of the important public buildings in Lindsay's downtown, the most prominent of which are the municipal complex of Town Hall, Fire Hall and Library. All stand out in their settings even though they share common materials (and, sometimes, architectural styles) with their commercial neighbours. In most cases, however, the public buildings are stylistically distinct from the private buildings, with Classical, Romanesque Revival or Modernist styles predominating. In addition, public buildings are often considerably larger, and taller, than the predominant one-to-three storey massing of the rest of the downtown core.

### **Conservation Issues for all Properties**

Most owners of older properties accept the added maintenance that such places often entail in return for the quality of setting they supply. That said, many older properties are very well built and are more robust than their newer counterparts. If the conservation regime suggested in this Plan is followed, owners of an older building will often have a better long-term investment than will owners of a new property.

The City and other public agencies own many of the landmarks within the District, and with that ownership comes an additional responsibility to show by example in any conservation and alteration work done. Since these buildings are special, they have often been designed by architects and incorporate high quality materials and construction techniques. As a result, any work undertaken on them requires a high level of care and expertise. The guidelines in the District Plan, especially those in the federal Standards and Guidelines (2<sup>nd</sup> ed. or as superseded) offer specialist advice on how to address the unique issues that arise in landmark heritage buildings.

With all older properties, issues arise in finding skilled tradespeople (and materials) to do the maintenance work required for some parts of older buildings. If such people are available, they are sometimes booked well

in advance and charge higher rates than would everyday contractors. Municipalities can be of assistance here by providing lists of qualified specialist contractors, even though public agencies are not able to recommend specific firms.

On residential properties, the most vulnerable parts of the public face of houses are the wooden details such as those found in eaves, verandahs and porches. Exposed to the elements and, in the case of entrances, to everyday wear and tear, these wooden details tend to require ongoing maintenance if they are to survive. Often the temptation is simply to remove them, by covering a cornice or by taking off a porch. But this action also removes much of the visual character of the house and often leaves an ugly scar on the brickwork where the wooden structure once attached. Since Lindsay prides itself on its porches, extra effort should be made to conserve these elements.

Other issues include upgrades to windows, where upgrading the existing windows sometimes seems more onerous than replacing them with new units. While there are many manufacturers able to supply windows that are energyconserving while compatible with heritage settings, such as those offering double glazing and true muntins, conservation best practices recommend retrofit rather than replacement as being a better long-term investment as well as a more sustainable practice. City staff, using the guidelines in this Plan, can advise property owners on best options. And in making alterations or additions to older buildings, finding the best design approach requires careful thought if the end result is not to be a jarring contrast between old and new. Again, the guidelines in the District Plan offer sound advice on ways of resolving this issue.

Paint colour is a perennial issue, but paint colour types and colour schemes will not be prescribed in the District Plan. The Streetscape and Façade Guidelines that have been prepared for downtown Lindsay identify a palette of colour schemes that have been recommended for properties within the downtown core.

As is evident from the foregoing discussion, guidelines for Heritage Conservation District primarily address the parts of a property that are visible from the street; in other words, the front. In Lindsay, the guidelines in the District Plan apply primarily to the façade and encourage additions and alterations to the building exterior to be undertaken on the back of the building and, in some cases, on the sides.

### 4.2 Steps in the Conservation Process

As explained above, the main reason to designate a district is to conserve its heritage resources. Conservation within a District involves careful attention to the area's (and the property's) heritage attributes while encouraging positive change. Conservation of built heritage resources covers the three main approaches to conservation described in the definition above. Within these three approaches, the Parks Canada Standards and Guidelines (2<sup>nd</sup> ed. or as superseded) provide a comprehensive summary of the steps necessary to conserve heritage properties. The document begins with a set of overall standards governing all types of conservation work, followed by detailed guidelines that provide options for specific conservation projects. Based on that document, the main components of the conservation process can be summarized below, in three major steps:

- Step One: Understanding
  - Refer to the property descriptions in the heritage inventory to determine the heritage value and any heritage attributes/ character-defining elements of the subject property (especially the facade composition, cladding and windows).
  - o Check on site and document current condition and changes made over the building's history.
  - o Augment site investigation and the inventory with archival and oral research, where possible.
  - o Assess the property's relationship to the streetscape and District (especially height, setback, architectural design).
- Step Two: Planning
  - o Keep or find a suitable use for the property.
  - o Identify the needs of current and prospective users as well as municipal requirements.
  - o Select the primary conservation process.
  - o Review the standards that apply to the selected process (from the Standards and Guidelines 2nd ed. or as superseded.).
  - o Follow the guidelines for that process (from the Standards and Guidelines 2nd ed. or as superseded.).
  - Review the proposed scope of work with the City Planning and Building Departments to determine if a permit/application is needed.

- Review the proposed scope of work with a (heritage) contractor to determine budget and schedule: make revisions to the proposed scope of work as required.
- If required, submit Application for Alteration/Building Permit to the City
- Step Three: Intervening
  - o Undertake the proposed project.
  - o Do regular maintenance.

### 4.3 Maintenance

The majority of work within the District will involve conservation of the existing physical fabric. Maintenance does not require a heritage permit (technically termed an "application for alteration"). Maintenance, as well as rehabilitation and restoration, will be ongoing activities that are needed to retain and enhance the District's heritage attributes. As with any property, the onus is on the owner to monitor building condition and to plan for both regular and periodic work that will be needed.

There are several degrees of work entailed in conserving older buildings, and one or several of these may be involved, depending upon the situation. They are:

- Protection and stabilization (where portions of a building are badly deteriorated, to stop further decay)
  - o Assessing condition
  - o Closing openings in the roof and walls, and filling broken windows
  - o Preventing water infiltration
  - o Securing against structural collapse
- Routine maintenance (for special architectural features)
  - o Retaining requisite contractors to do work requiring specialist skills
  - o Annual monitoring of building condition
- Cleaning (periodic, using methods befitting the cladding materials)
  - o Undertaken only to retard deterioration or to reveal obscured surfaces
- Reconstruction (of deteriorated or missing elements)
  - o Only to be undertaken based on documentary evidence

Recommended Maintenance Checklist Regarding Exterior Building Conditions				
ltem	Spring	Summer	Fall	Winter
Check attic	•		•	
Check eaves trough and				
downspouts	•		•	
Check roof for damaged				
roofing materials	•		•	
Plan landscaping to avoid soil				
settlement and ponding	•			
Check caulking for air and				
water leaks	•		•	
Check & lubricate weather				
stripping	•		•	
Check exterior cladding	•		•	
Check windows & screens are				
operating properly	•		•	
Check sheds and garages		•		
Prune trees close to building				
(consult arborist)				•
Check fireplace & chimney			•	
Check for condensation				•
Check for ice damming				•
Check interior face of exterior				
walls for moisture or blistering	•			•
Check that no wood is stacked				
against the building.	•			
Check fencing for deterioration	•			

For a schedule of ongoing conservation, refer to the following chart:

### 4.4 Guidelines for Maintenance

### 4.4.1 Roofs

### **ROOFING MATERIAL**

- On roof areas visible from the public right-of-way, here original roofing remains in place, use replacement roofing material to match original material. Where the existing roofing material differs from the original material, it is preferable that replacement material match the original material. Since most commercial buildings within the downtown core have shallow-pitched or flat roofs that are not visible from the street, choice of roofing material is open.
- Make an effort to recondition existing standing seam metal roofs. Existing standing seam metal roof should not be covered over with dissimilar roofing material.
- For asphalt shingles, use premium quality for maximum life expectancy (up to 30 years); use grey, brown or black colours.
- Provide a continuous air barrier system, insulation, and ventilation at attics to prevent the formation of ice dams. On roofs prone to ice dam formation, install additional waterproofing when re-roofing. The presence of a continuous air barrier system prevents warm interior air from entering the attic space and is a significant defence against ice dam formation.

### CHIMNEYS

- Retain existing chimneys whenever possible, even if they are no longer functional, in order to conserve the symmetry and architectural detailing of the building roofline.
- Repair/replace deteriorated material with like materials and replicate original detailing and bond pattern, based on documentary evidence.
- Line the chimney to prevent deterioration by acids and water vapour from the exhaust gases.

#### GABLES AND DORMERS

- Keep decorative turrets and gables free of siding or coverings that obscure details.
- As with other exterior components, replace deteriorated material with like components in the original design, or replicate based on documentary evidence.
- Ensure weather resistance in new material and in dormers with adequate preservatives and insulation as well as bird protection measures.

### SOFFITS AND FASCIAS

- Avoid covering original materials with new materials.
- Strip and repaint original painted surfaces; identify causes of paint film peeling and blistering prior to repainting.
- Retain fascia detailing (e.g. verge boards or pressed metal); replace deteriorated wood with new wood cut to replicate the original.
- Eaves troughs and down spouts are recommended to be installed for the control and diversion of roof water run-off. Eaves troughs and down spouts should be discreet in appearance and connected to the municipal stormwater system, where possible.
- Down spouts should be directed away from the building and away from pedestrian areas.
- Refer to the "Alterations" section of these guidelines for contemplated alterations to roofs.

### 4.4.2 Exterior Walls

Streetscape and Façade Guidelines for Downtown Lindsay identify building materials for exterior walls that reflect the heritage character of the downtown. In addition, the following guidelines are offered.

### BRICK AND STONE

- Keep rainwater from continuous contact with masonry walls (e.g. by ensuring proper drainage from roof surfaces and by retaining roof overhangs).
- Non-heritage contributing cladding that has been applied over original cladding should be removed (e.g. aluminum siding applied over brick or clapboard).
- Re-pointing of brick and stone masonry should match the colour and profile of the original mortar and be of the appropriate type and mixture that will not damage the masonry material.
- Existing brick or stone masonry should not be sandblasted to remove paint finish. Use of chemical paint stripper is acceptable provided it does not damage the brick or stone surface.
- Painting of brick surfaces is not recommended. It is also not appropriate for stone.
- Cracked or deteriorated stone surfaces should be stabilized using concealed non-oxidizing pins and epoxy injections.
- Replacement stone should closely resemble the original.

 Protect brick and stone masonry from spalling at grade. Salt should not be used as de-icing agent adjacent to masonry structures and ensure positive drainage away from foundation walls.

#### WOOD SIDING

- Preserve as much as possible of original material when making repairs, and replace deteriorated material with similar material.
- Keep wood siding from contact with the ground to avoid rotting and insect damage.
- Whenever possible, replace natural wood siding with new natural or pre-finished wood siding, cut to the same profiles as the original.
- Do not replace wood siding with vinyl or aluminum siding, as they are easily damaged and cover original material. If wood siding cannot be used, fibre-cement board is an acceptable substitute.

#### STUCCO

- Repair stucco with modern assemblies: match original appearance in colour, texture and finish, retaining specialists in exterior stucco work.
- Avoid the use of External Insulation Finish Systems (EIFS) as they require very careful installation if they are not to obscure architectural details or cause moisture retention problems for the underlying structure.

### 4.4.3 Decorative Trim and Details

- Regularly inspect, repaint and use wood preservatives on decorative wood components.
- Avoid using stock mouldings in standard profiles: instead, preserve and restore as much of the original trim as possible and use original elements as templates for replacement sections.
- Choose paint colours that are compatible with the heritage character of the District and that are complementary to the age, style and detailing of the subject building.
- For extensive repainting work, select professional painters with specialist knowledge of paint types and application techniques appropriate for older buildings.
- Cornices were a prominent feature of the facades of many of the commercial buildings lining Kent Street. Some of them were constructed of masonry, some of wood, some of metal, and some of combinations of these materials. Regrettably, a number of them deteriorated and have been removed or drastically simplified. Where they continue to exist, masonry cornices and components of cornices should be regularly

pointed, and wood and metal ones repainted. Where possible, missing cornices should be restored, using the best photographic evidence available of their condition before they were removed.

### 4.4.4 Porches and Verandahs

- Original versions of these elements should be retained; removal or substantial alteration should be avoided, and original details conserved or replaced with new wooden versions.
- If a porch or verandah is being restored or replicated, do so only after finding documentary evidence of the original appearance. Since such exterior elements deteriorate more quickly due to exposure to the elements, decisions may need to be made as to which of several earlier versions of the structure should be the model for the proposed work, based on the heritage attributes of the building.
- Ensure that the new or repaired porch is properly underpinned with footings extending below frost and with forms of skirting that promote good ventilation and prevent animal intrusion.
- Avoid fibreglass or plastic replicas of wooden details unless there are no other reasonable options, provided they match the shape and size of the details they are replacing.

### 4.4.5 Windows and Doors

- Original windows that suit the heritage character of the building should be maintained rather than replaced. In most cases, wooden sash windows and storm windows, if properly fitted and maintained, can provide superior thermal insulation. However, where replacement is necessary, wood double glazed units with true muntins are preferred, and similar units with false muntins are acceptable.
- Original stained glass windows should be conserved and repaired; replacements for broken or missing glass should replicate the original and complete replacements should have glass details in colours and shapes similar to the original.
- Non-heritage contributing exterior storm windows should be removed; wood double glazed windows are recommended instead.
- Refer to the "Alterations" section of these guidelines if existing windows are sufficiently damaged that they need to be replaced. Avoid the use of aluminum or vinyl-clad windows: if they must be used, match the style, size and proportion of the original wooden windows, and provide a frame that can be painted to match the rest of the facade fenestration. Wood double glazed windows are available and are a preferred replacement option.

### 4.4.6 Awnings and Shutters

Streetscape and Façade Guidelines for Downtown Lindsay provide recommendations for Downtown Lindsay with respect to awning and shutters that are consistent with the downtown's heritage character. In addition, the following guidelines are provided.

- Original exterior shutters and shutter hardware should be conserved and maintained. Missing louvers and hardware should be replaced.
- Shutters should only be installed on buildings that would have originally had them and should be of the size and design appropriate to the original buildings. Modern shutters in contemporary materials (e.g. aluminum) and in sizes smaller than the window opening, should be avoided.
- Preserve original doors, details, glass, hardware, door surrounds and entrance openings whenever possible.
- Choose storm doors and screen doors that are appropriate for the age and style of the building, and use wooden framed doors where practical.

### 4.4.7 Foundations

- Ensure positive drainage away from all foundation walls.
- Inspect foundations for cracking, settlement or loose materials, and repair accordingly.
- Foundations with noticeable settlement should be inspected by a structural engineer and may have to be rebuilt. Temporary support for the wall above the foundation work may be required.

#### 4.4.8 Utilities and Telecommunications Installations

- Locate utility meters (gas, electricity) away from the street facade, on side or rear walls, whenever possible.
- Above-grade services connections (e.g. wires) should be grouped together and linked to the building in locations away from the street facade.
- Avoid locating electrical conduit on the exterior face of the building visible from the street.
- Air conditioning units (both window and roof-mounted) should be located away from the street facade if possible.
- Where possible, locate, or relocate, satellite dishes and antennas away from the street facade.

### 4.4.9 Accessibility

- Design exterior inclined walking surfaces with grades of 5% or less. The 5% grade is easier to negotiate than the 8.3% OBC maximum grade, and also has the benefit of not requiring that a guard assembly be installed.
- A power operated lift is another solution.

### 4.4.10 Environmental Sustainability

### GENERAL

- Make efforts to employ environmental sustainability measures, provided that the measures do not compromise the heritage attributes of the property or the surrounding area.
- Diligent building maintenance contributes to environmental sustainability by reducing the unnecessary consumption of resources as well as stress on landfill sites.

#### **BUILDING ENVELOPE**

- Insulate and air/vapour-seal exterior walls from interior (not exterior) where recommended. Insulating heritage structures can significantly affect masonry envelopes, rapidly shortening the life expectancy of existing materials through increased freeze/thaw cycles. Interior masonry surfaces should be repaired and convective air leakage should be reduced on the interior side (e.g. by applying a 25mm layer of spray-applied polyurethane foam insulation).
- A building with an upgraded air-tight building envelope will require mechanical ventilation rather than passive ventilation. Dedicated air intake and exhaust louvers will be required for living space air as well as for combustion air. New air intake & exhaust louvers should not be visible from street.

#### MECHANICAL SYSTEMS

 Air intake & exhaust vents should not be visible from the street. Coordinate location of mechanical equipment internally to eliminate penetrations visible from street. High efficiency gas fired appliances (boilers, furnaces) require power vented exhausts, typically horizontally through a sidewall rather than vertically like a conventional chimney, which will be possible only on corner properties within the downtown; otherwise, vertical venting will be necessary.

### SOLAR PHOTOVOLTAIC/THERMAL PANELS/SKYLIGHTS/WINDMILLS

- Do not take trees down to allow more sunlight to be directed to proposed panels.
- Panels should not be visible from the street.
- Skylights should be installed flush with the roof profile.
- Micro-windmills (vertical axis) should be set back from the cornice line so as to be less visible from the street.

#### HEAT PUMPS

- Heat pump units should not be visible from street.
- Conduit and supply tubing should not be visible from the street.

Wood burning chimneys

- Retrofit existing chimneys appropriately to accommodate high efficiency EPA wood burning appliances.
- Avoid new chimneys at the front and sides of the exterior of the building.

#### 4.4.11 Signage

The municipality's Sign By-law for Downtown Lindsay articulates sign requirements within the downtown area. The Streetscape and Façade Guidelines for downtown Lindsay also provide signage character recommendations that reflect the downtown's heritage character.

- Signage should be contained within the signboard above the main floor display windows or perpendicular to the facade.
- Light signs directly with light fixtures attached to the building facade.
- Do not use internally-lit plastic signage.
- Lighting of fixed or hanging signage should meet dark sky guidelines to avoid light pollution by being directed downwards.
- Encourage the use of decorative hanging signs projecting from the facade.
- Encourage the use of retractable (not fixed) awnings, incorporating signage.

# 5. Conservation Guidelines for Building Alterations and Additions

### 5.1 Introduction

The guidelines that follow contain recommendations for new work/ additions and contemporary repairs/alterations that are not maintenance activities. Repair and maintenance activities that constitute ongoing conservation care are addressed in Section 4.0.

Guidelines for alterations and additions are organized in two groups. "Contributing" properties make the direct contribution to the Heritage Character of the District as a whole. The second group comprises "noncontributing" properties. The guidelines that apply to non-contributing properties are intended to ensure that they do not compromise the heritage character of the District as a whole by adding further inappropriate changes to the building, or to offer suggestions for their integration or ultimate replacement with a more compatible structure.

- The first step is to prepare a strategy for undertaking the proposed work. The five key questions to be asked at each stage of consideration of a proposed alteration to property in the District are as follows:
  - o In what ways will the proposed alteration affect the overall character of the streetscape of the District?
  - o ls it possible to find ways to shape an alteration to maximize the extent to which it enhances the heritage character of the District?
  - o What will be the impact of the proposed alteration on the property's heritage attributes?
  - o ls it possible to find ways to shape the proposed alterations to minimize that impact?
  - o If the proposed intervention was commonly applied to other properties would the cumulative impact be in keeping with the overall character of the District?

### 5.2 General Practices for Alterations and Additions

Alterations and Additions to heritage properties require an Application for Alteration process to be conducted through the City, as described in Part D of the Plan, which makes available City Heritage staff resources to ensure the best practices for managing property changes are identified.

Alterations include major changes such as additions, the construction of multiple dwelling units within an existing building, or the replacement of heritage elements that cannot be maintained and repaired using the conservation measures described in Section 4.

### 5.2.1 General Guidelines for Alterations

- Find out as much as possible about the appearance and style of the building during its various evolutions in order to determine the best options for alteration that respects the property's heritage attributes.
- In the absence of documentary evidence, examine the building itself to determine original design details, materials and layouts.
- Look for properties within the District that are similar in age and style for further evidence of details and materials suitable for use in an alteration.
- If original materials and construction are available, avoid replacing them with contemporary materials and construction methods.
- Original elements such as windows, doors, porches, verandahs and their details should be retained and restored whenever possible.
- Model replacement features and building forms on the originals in style, size, proportions and materials, whenever possible.
- When in doubt, make changes reversible and as inconspicuous as possible.
- Record the alteration and retain samples of original materials that have been replaced.

### **5.2.2 General Guidelines for Additions**

- Additions should be complementary to the main building and clearly secondary in terms of size; they should also be clearly distinguishable in form and detail.
- Additions should be located away from the main street facade, at the rear of the building.

- The height of the addition should be no more than that of the main building and, preferably, lower, in order to clearly distinguish it from the original building, unless set back within a 45 degree angular plane (from the centreline of the street ROW).
- Construction of additions should not entail removal, covering or other adverse impacts on the heritage attributes or other important architectural features of the original building.
- Additions should avoid causing irreversible changes to the original building.
- Where additions are visible from the street they should include a cornice that is carefully aligned with neighbouring buildings and be of similar proportions.
- Rear addition roof ridgeline height should not exceed the existing building roof ridgeline or be within the angular plane described above. Where the existing roof is a mansard roof, the top of parapet will be considered as the ridgeline.

### 5.3 Specific Guidelines for Alterations to Contributing Buildings

### 5.3.1 Roofs

- If possible, during the alteration process, record the alteration and retain samples of earlier materials that have been replaced.
- Roof profile visible from the street should remain unaltered.
- Changes to portions of the roof not visible from the street are permitted.
- Replacement roofing material should be compatible with the age and architectural style of the specific property.

### 5.3.2 Windows

- Make efforts to re-build or recondition existing heritage- contributing windows before replacing them.
- Where existing heritage- contributing windows are too damaged to be reconditioned, new replacement windows should replicate the sash, stile, and muntin pattern of the original.
- "False" divided lights are permitted and should have true muntins at the exterior of the glass.
- Do not alter the location, size, and shape of all existing windows facing, or visible from, the street.

- Avoid creating new openings for windows on facades visible from the street.
- Avoid the use of mirrored glass.
- Avoid replacing hung sash windows with casement or other windows.
- Where a replacement window is used it should be energy efficient (such as Energy Star rated) wherever possible.

### 5.3.3 Cladding

- Make efforts to replace exterior cladding that has degraded beyond repair with new or reclaimed material to match.
- Existing exterior cladding that is appropriate to the age and architectural style of the property should not be covered over with different cladding.
- Cladding that is part of a new addition should be distinct from the cladding of the existing building.
- Acceptable cladding for a new addition includes: brick masonry; stone masonry; wood clapboard; fibre cement board with paint finish; stucco; wood shingles (where permitted by Building Code).
- Vinyl siding or asphalt shingles are not acceptable claddings for a new addition.

#### 5.3.4 New multiple dwelling units in existing building

- Required secondary means of egress should be integrated at the interior of the building. Where an exterior fire escape is required (and where permitted by Building Code), the fire escape should be located so that it is not visible from the street wherever possible.
- Hydro and gas meters, conduit, cable connections, telephone connections etc. should be located at the side of the building where access permits, or at the rear of the building wherever possible. No service connections or consumption meters should be located facing the street wherever possible, or should be screened within an openable cabinet if on the street face.
- Parking spaces required by new dwelling units shall be accommodated on the street or in rear parking lots accessed by side driveways or laneways, where such access routes currently exist.

### 5.3.5 Signage

The municipality's Sign By-law for Downtown Lindsay articulates sign requirements within the downtown area. The Streetscape and Façade Guidelines for downtown Lindsay also provide signage character recommendations that reflect the downtown's heritage character.

### 5.4 Specific Guidelines for Alterations/Additions to Non-contributing Properties

These properties shall be subject to the foregoing guidelines, with the following exceptions:

• Make efforts to carry out maintenance using materials and methods that do not detract from the heritage attributes of the area.

### 5.4.1 Windows

- Location, size, and shape of existing windows facing, or visible from, the street can be revised.
- Where visible from the street, new window openings should be designed so that the horizontal and vertical architectural elements are aligned with existing buildings.
- Horizontal slider windows should be avoided.

### 5.4.2 Cladding

• Existing cladding is permitted to be covered over with different cladding that is more compatible with the heritage character of the adjacent buildings.

## 6. Guidelines for New Construction/Infill

### 6.1 General

- New buildings are not required to replicate an existing heritage style but should follow the facade proportions, proportion of window openings to wall area, materials, and design devices (e.g. cornices, string courses dividing storeys) of existing Contributing buildings in the area.
- Attempt to match the setback, footprint, size and massing patterns common on the streetscape in which the property is located, especially in the context of the immediate neighbouring properties.
- Take advantage of unique conditions, such as corner properties, by providing architectural details and features on both street facades or visible upper storeys.

### 6.2 Massing

- New construction should consider and respect the scale and massing of adjacent buildings, reflecting the base, middle and top of those buildings.
- New construction should generally maintain front wall alignment with adjacent existing buildings' front walls.
- New construction should respect the pattern of façade division by ensuring that the horizontal and vertical architectural elements are aligned with neighbouring buildings.
- New construction should maintain the height of adjacent buildings.

### 6.3 Roofs

• Flat roofs are permitted in commercial buildings, but gable or mansard roofs are recommended in institutional and residential properties.

### 6.4 Windows

- Windows should be vertically aligned from floor to floor and horizontally aligned with neighbouring buildings.
- Entries and display windows should be placed at regular intervals consistent with the pattern established on that block.
- A window/wall ratio that has a greater proportion of wall is preferred.
- Large blank expanses of glass are discouraged, but the appearance of divided lights is not required.

- Where 'false' divided lights are proposed, make efforts to use true muntins at the exterior surface of the glass.
- Hung sash, casement, awning, or hopper windows are acceptable.
- Do not use horizontal slider windows.
- Windows may be made of: wood; wood with painted extruded aluminum exterior; fibreglass with painted extruded aluminum exterior; vinyl with painted extruded aluminum exterior; thermally broken extruded aluminum frames with painted exterior finish.
- Avoid using white vinyl windows.
- Do not use mirrored glass.
- Use energy efficient (e.g. Energy Star-rated) windows.

### 6.5 Cladding

• Acceptable cladding materials include: Brick masonry; stone masonry; fibre cement board with paint finish; stucco; where permitted by Building Code.

### 6.6 Porches, Verandahs and Balconies

- Avoid using white vinyl windows.
- New balconies are acceptable.
- Open-air or glazed-in porches and verandahs are acceptable.

### 6.7 Signage

The municipality's Sign By-law for Downtown Lindsay articulates sign requirements within the downtown area. The Streetscape and Façade Guidelines for downtown Lindsay also provide signage character recommendations that reflect the downtown's heritage character.

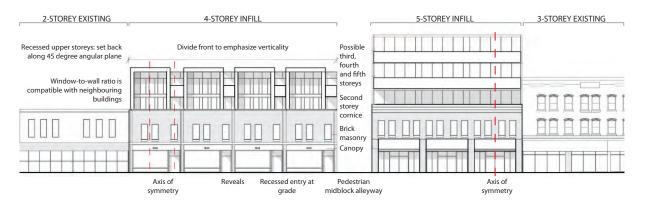
The following images show typical elements of the commercial facades within the HCD and illustrate infill options that are compatible with the District's heritage attributes.



#### DOWNTOWN LINDSAY - TYPICAL COMMERCIAL FACADES

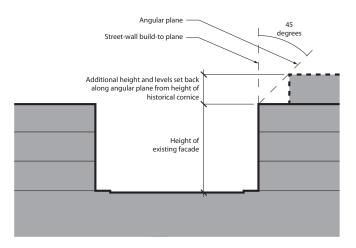


- Restored eyebrow dormer windows
- Restored wood shingle roof
- Restored soffit and profiled eave framing
- Restored brickwork
- Restored wood hung sash windows with muntins
  Restored ornamental brick band and detailing
- Carved and painted signage (with top
- lighting, not back lit)
- Restored ornamental capitals and moulding
- Restored storefront glazing with muntins
- Restored wood panel bases
- Recessed entrances
- Pilasters divide vertical bays



#### DOWNTOWN LINDSAY - EXAMPLES OF APPROPRIATE INFILL

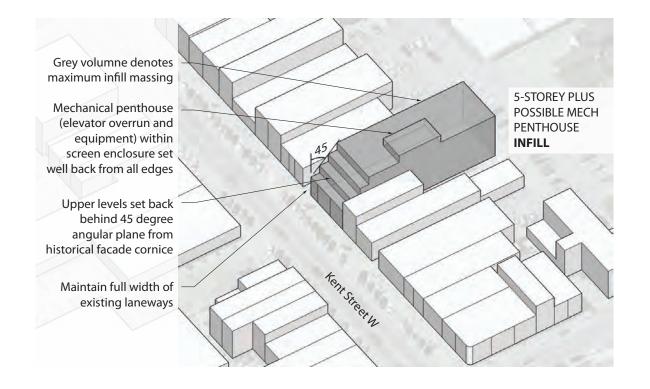
#### DOWNTOWN LINDSAY - SECTION THROUGH STREET AND APPROPRIATE INFILL

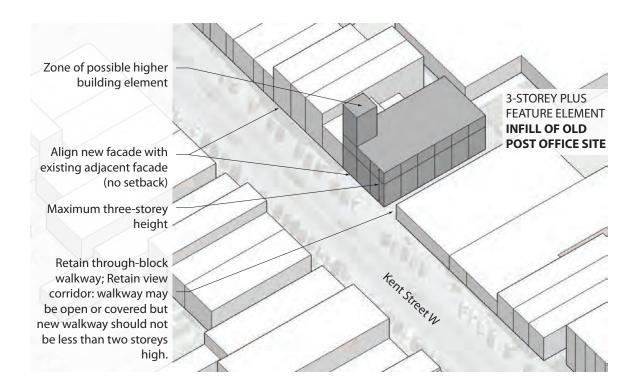


### DOWNTOWN LINDSAY - COMPONENTS OF TYPICAL 19TH CENTURY COMMERCIAL BUILDING FACADES



### DOWNTOWN LINDSAY - APPROPRIATE MASSING FOR INFILL





### DOWNTOWN LINDSAY - APPROPRIATE MASSING FOR INFILL OF OLD POST OFFICE SITE

# 7. Guidelines for Streetscapes and the Public Realm

### 7.1 Introduction

The assembly of building frontages, open spaces, streets and laneways collectively make up the character of the District and, in combination, are greater than the sum of their parts. They constitute the "public realm". They create a "sense of place" that is defined in this Plan as the "heritage character" which, in turn, is made up of the essential "heritage attributes". These spaces were not originally designed as a unit, but were the result of many individual design decisions made incrementally, over time. However, there was consensus on some underlying principles that created a generally harmonious relationship between the different elements. It is these principles that form the basis for the following guidelines.

Guidelines in the District Plan, in concert with those in the Streetscape and Façade Design Guidelines for downtown Lindsay, illustrate ways in which civic upkeep and improvements can reinforce these established patterns with sensitive installation of lighting, tree planting and street furniture. And when the streets need to be dug up to repair or install municipal services, the guidelines also provide advice on ways to do so without diminishing the District's heritage values.

In the commercial back yards, the service laneways and parking lots often double as informal pedestrian routes and outdoor amenity space for building tenants. Here the guidelines suggest improvements that would make these spaces more attractive, functional and safer. Outdoor amenity space can be formalized, as can service access. Parking here can often be better arranged to provide more efficient layouts. Links between the rear lanes and the street can be better lit, paved and signed. Overall, the front and rear parts of downtown commercial properties should be seen as a unit, working together as shared public and private space.

In both the public and the private realm, the street and block layout results in views across back and side yards that offer intriguing glimpses of town landmarks, such as church steeples, the fire hall tower and tree canopies. Keeping these views from being obscured by new construction will be important in maintaining the heritage character of the District. For general guidelines to be applied to urban downtown heritage districts such as Downtown Lindsay, refer to Section 4.1 of the Parks Canada Standards and Guidelines (2<sup>nd</sup> ed. or as superseded), especially the sub-sections addressing land use, visual relationships, and built features. As applied to Lindsay, the following guidelines cover streetscapes and the public realm:

### 7.2 Streetscapes

Streetscape and Façade Design Guidelines for downtown Lindsay provide recommendations for Downtown Lindsay that are consistent with the downtown's heritage character. In addition, the following guidelines are provided.

#### 7.2.1 Lanes and pathways

- Treat the rear and side walls of District buildings that are visible from lanes and pathways with similar care to that given the main facade. Encourage pedestrian use of these means of gaining access to downtown buildings and sidewalks.
- Improve the appearance of these access routes with better lighting, paving, and ongoing maintenance. Add display windows or advertising/interpretive images along pathways to make them more attractive.

### 7.2.2 Public road allowance

- The existing streetscape improvements have been in place for many years and some are showing their age. They should be upgraded over time following the guidelines of the Streetscape and Façade Design Guidelines, as echoed in the guidelines in the District Plan. The design should include, but not be restricted to, such components as parking and loading, plantings, paving, bicycle lanes and storage, street furniture and public art.
- The current placement of utilities infrastructure underground should be continued in order to keep the District viewscapes as uncluttered as possible.

### 7.2.3 Lighting

 At the time when the existing fixtures are to be replaced, there should be no attempt to have falsely historic street lighting distinctive to the District. The City should use fixtures that are simple and unobtrusive and that incorporate banner arms and electrical outlets. New lighting should minimize light spill and glare, meeting guidelines for dark sky conditions. As budgets permit, it will be advisable to replace the existing high pressure sodium fixtures with ones that provide a quality of light better suited to pedestrian environments. Metal halide or, if feasible in future, LED luminaires, should be considered for possible installation in the District.

• Special lighting should be considered for key buildings within the District, especially the City Hall. A qualified lighting designer should be retained to prepare a lighting master plan for public buildings in the District.

### 7.2.4 Street furniture and signage

- Street furnishings such as benches, trash receptacles and bicycle racks are a major component of the District streetscape. When the opportunity arises to implement the recommendations of the Streetscape and Façade Design Guidelines, new furniture should be compatible with the District's heritage character but not falsely historic, and should be co-ordinated with the City's standard selections of such furnishings for downtown installations. Any comprehensive upgrade of street furniture should take place as part of an overall streetscape design.
- Municipal regulatory signage should be kept to a minimum and signs should be grouped on existing poles whenever possible.
- Consideration should be given to having special street signage for streets within the District, in compliance with municipal signage standards. A signage plan for the District should be undertaken to guide any proposed changes to existing street signage.

### 7.2.5 Plantings

- As described in the Streetscape and Façade Design Guidelines, new trees chosen for planting on public street rights-of-way shall be chosen for their ability to thrive in Lindsay's soil and climatic conditions. They should be non-invasive species. Tree location and canopy type and height should be assessed so as to avoid conflict with below-andabove-grade services. Species selection and tree location shall be made upon recommendations from a landscape architect and/or certified arborist, in consultation with the City staff.
- The historic pattern for street tree planting located trees on the side streets, and none on Kent Street, creating a visual distinction between the main street and the side streets. This pattern should be re-instated in future, as an aspect of the Streetscape and Façade Design Guidelines.

#### 7.2.6 District identity

• Further means of supporting the Districts' distinct character can include special treatments of the streetscape. As shown in the Streetscape and Façade Design Guidelines, these can include, but not be restricted to, decorative banners, contrasting paving at street crosswalks and intersections, interpretive plaques, signage and murals.

# PART D: Implementation Process



## 8. Heritage Management

## 8.1 Introduction

Once the District is designated, all owners of property within the District must comply with the requirements of the Ontario Heritage Act and the District Plan. After designation of a heritage conservation district, the municipality assumes responsibility for managing change within the District and for overseeing conservation and development activity.

This process need not be onerous for property owners. The District Plan identifies the types of changes in the District the City wants to encourage and provide the means to "fast-track" them, in most cases by exempting such changes from the requirement to apply for a heritage permit. In other words, to the extent permitted by the legislation, the heritage permit process is meant to be pro-active rather than restrictive.

## 8.2 Heritage Permit Applications

The City's primary management tool is an "Application for Alteration under the Ontario Heritage Act" (also known as a "heritage permit") which is required for any action that may affect the heritage attributes/ character defining elements within a Heritage Conservation District (HCD). These heritage attributes/character defining elements can be located on an individual property or in the public realm. Properties designated under Part IV of the Act may have additional aspects related to their reasons for designation that may require heritage permits (as in the case of designation of interior elements).

The "Application for Alteration under the Ontario Heritage Act" process is administered by the City heritage staff. Requests are processed according to the requirements of the Ontario Heritage Act and in accordance with Town requirements. Information concerning the application process can be obtained from the Economic Development Department.

## 8.3 Municipal Authority for Requiring an "Application for Alteration under the Ontario Heritage Act".

The Council of the Corporation of the City of Kawartha Lakes has the authority under s.42(1) of the Ontario Heritage Act to grant, grant with terms and conditions, or refuse an application for a permit to alter, demolish

or remove, or erect any building or structure within the HCDs. The Act states that:

No owner of property within the HCD shall do any of the following unless the owner obtains a permit from the municipality to do so:

- 1. Alter, or permit the alteration of, any part of the property, other than the interior of any structure or building on the property.
- 2. Erect, demolish or remove any building or structure on the property or permit the erection, demolition or removal of such a building or structure.

Applications for Alteration under the Ontario Heritage Act are required whether the owner is a private citizen, public agency, business or the municipality. The Province of Ontario and the Government of Canada, as senior levels of government, are exempt from the requirement but are encouraged to comply with the City's application requirements.

#### 8.3.1 When is an Application Required?

The Ontario Heritage Act stipulates that Applications for Alterations under the Ontario Heritage Act are required in HCDs only for work on the exteriors of buildings or structures, unless otherwise propertied by another type of designation such as a Heritage Easement or Part IV (individual property) designation.

The following chart illustrates the typical steps that a property owner should take when contemplating any alterations, additions, or other work to their buildings and properties within the Heritage Conservation District. City staff have delegated authority to make decisions relating to specific works.

### TABLE 1: HERITAGE PERMIT: CLASSES OF ALTERATIONS

		Heritage Permit Required		Heritage Permit Approval Authority
Type of Work		For Contributing Resources	For Non- Contributing Resources	
Maintenance      For the purposes of the Heritage Conservation District Plan,      maintenance shall be defined as the routine, cyclical, non-      destructive actions necessary to ensure the long-term conservation      of a protected heritage resource, and its heritage attributes.      Actions undertaken under the scope of maintenance should use the      same type of material to maintain the cultural heritage value of a      protected heritage resource, in keeping with the design, colour,      texture, and other distinctive features that is to be maintained      Typical maintenance actions include:      periodic inspections;      general property cleanup of rubbish and refuse;      general gardening;      painting;      replacement of broken glass in windows with same;      any work defined as maintenance within Part IV of the Ontario      Heritage Act designation by-law or easement agreement		No	No	No Heritage Permit Required
Interior Renov	ation	No	No	No Heritage Permit Required
Outbuilding	Erection of a small outbuilding not requiring a Building Permit and is not visible from the street and/or will not impact the identified heritage attributes of a contributing resource	No	No	No Heritage Permit Required

		Heritage Permit Required		Heritage Permit Approval Authority
	Type of Work		For Non- Contributing Resources	
Windows	Window replacement, same material, size, and design	No	No	Approval Authority Delegated to City Staff
	Window replacement, different material, size, or design, where window is visible from the street and/or may impact the identified heritage attributes of a contributing resource	Yes	No	
	Window open removal or addition, including skylight, where visible from the street and/or may impact the identified heritage attributes of a contributing resource	Yes	No	
	Shutter replacement, same material, size, and design	No	No	
	Shutter replacement, different material, size, or design	Yes	No	
	Shutter removal or addition	Yes	No	
Doors	Door replacement, same material, size, and design	No	No	Approval Authority Delegated to City Staff
	Door replacement, different material, size, or design where door is visible from the street and/or may impact the identified heritage attributes of a contributing resource	Yes	No	
	Addition of storm or screen door	No	No	
	Door opening removal or addition where visible from the street and/or may impact the identified heritage attributes of a contributing resource	Yes	No	
Roof	Re-roofing, same material and colour	No	No	Approval Authority Delegated to City Staff
	Re-roofing, different material or colour	Yes	No	
	Alteration to roofline	Yes	No	
Porch/ Verandah	Porch/verandah replacement, same materials, size, and design	No	No	Approval Authority Delegated to City Staff
	Porch/verandah replacement, different materials, size, and design where visible from the street and/or may impact the identified heritage attributes of a contributing resource	Yes	No	
	Porch/verandah removal or addition where visible from the street and/or may impact the identified heritage attributes of a contributing resource	Yes	No	

		Heritage Permit Required		Heritage Permit Approval Authority
Type of Work		For Contributing Resources	For Non- Contributing Resources	
Cladding, Soffit & Fascia, and Trim	Soffit and/or fascia replacement, same materials	No	No	Approval Authority Delegated to City Staff
	Soffit and/or fascia replacement, different materials	No	No	
	Replacement of siding/cladding, same material, colour	No	No	
	Removal/installation of cladding/siding, different material, colour where visible from the street and/or may impact the identified heritage attributes of a contributing resource	Yes	No	
	Replication of decorative trim, same material, colour	No	No	
	Decorative trim removal or addition, different material, colour	Yes	No	
Other Exterior Alterations	New or increased parking areas (especially front yard)	Yes	Yes	Approval Authority Delegated to City Staff
	Repaving of existing parking area without expansion, same material	No	No	
	Repaving of existing parking area without expansion, different material	No	No	
	Addition or alteration visible from the street and/or may impact the identified heritage attributes of a contributing resource (e.g. solar panel)	Yes	No	
	Chimney repointing, same material, design	No	No	
	Chimney replacement, different material, design	Yes	No	
	Chimney removal or addition	Yes	No	
	Repair to eaves trough, same material, design	No	No	
	Repair to eaves troughs, different material, design	No	No	
	Addition of/change to eaves trough	No	No	

Type of Work		Type of Work		Heritage Permit	
		For Contributing Resources	For Non- Contributing Resources	Approval Authority	
Major Interventions	Erection of a new building or structure (requiring a Building Permit) on same property, where new building or structure is visible from the street and/or may impact the identified heritage attributes of a contributing resource	Yes	Yes		
	Addition or major alteration visible from the street and/or may impact the identified heritage attributes of a contributing resource	Yes	Yes	Council Approval Required	
	Demolition of an existing structure (Demolition Permit)	Yes	Yes		
	Relocation of an existing structure to another location	Yes	Yes		

#### 8.3.2 What is the Application Approval Process?

All applications for approval must follow the requirements of the Ontario Heritage Act. In order to do so, the application for alteration (heritage permit) process is as follows:

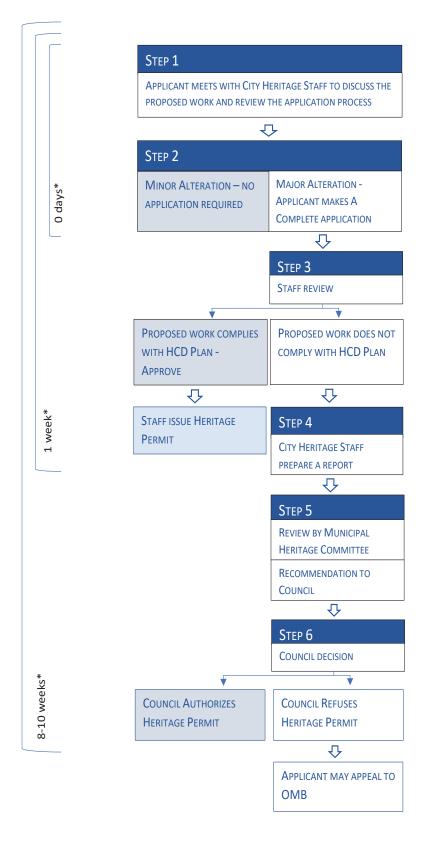
- **Step 1**: Applicant meets with City heritage staff to discuss the proposed work and to review the application process
- Step 2: Applicant makes application
- **Step 3**: There are four versions of this step, depending upon the type of application (see the accompanying chart).

Heritage staff review the application and:

- a) grants the application with no conditions;
- b) grants with conditions;
- c) refuses the application; or
- **d**) determines that the application is a major alteration requiring further review by the Municipal Heritage Committee and approval by Council.

In the case of c) or d), Heritage staff submits a report with the application to the Municipal Heritage Committee. The Municipal Heritage Committee reviews the report and application and makes recommendations to Council. Council can then decide to grant, grant with conditions, or refuse the application. The applicant has the right to appeal refusal to the OMB (under Section 44 of the OHA). In addition, staff or an applicant has the option to request that any application be forwarded to the Municipal Heritage Committee for their consideration.

#### APPLICATION FOR ALTERATION PROCESS



Some examples of terms or conditions that Council may request include:

- If the proposed development could involve significant changes to the character of the District<sup>1</sup>, the City may require the proponent to supply a Heritage Impact Assessment and/or Conservation Plan, to be prepared by a qualified heritage consultant<sup>2</sup>, analyzing the impact of any proposed work on the heritage attributes of the property, neighbouring properties, and the HCD as a whole. The report contains a fitting conservation strategy and recommends approval of the permit application as submitted, provides alternatives, or recommends refusal. Requirements for the scope and format of Heritage Impact Assessments are to be determined in consultation with City heritage staff.
- Documentation of the property prior to the work being proposed in the application. This typically involves historical research, photography of current conditions, measured drawings and may also include requirements for salvage of identified components. Copies of the documents are typically submitted to the municipality for their records.
- Archaeological assessments<sup>3</sup>.
- A heritage conservation easement agreement under the Act, to be registered on title, or similar covenant, requiring standards of maintenance or conservation work in return for permitted financial or planning incentives.
- Commemoration of the property, for example through installation on the property of an interpretive plaque.

A complete application for a heritage permit must be consistent with the requirements of the Ontario Heritage Act and the City of Kawartha Lakes. Once a complete application has been submitted, the Act requires the municipality to either grant or refuse the permit within a period of 90 calendar days. Approval will be granted as long as:

• There are no material changes to plans, specifications, documents or other information that forms the basis for issuing the permit, and;

<sup>&</sup>lt;sup>1</sup> Note that this requirement also applies to properties that are adjacent to the District. In this context, "adjacent" is defined according to the meaning described in this HCD Plan.

<sup>&</sup>lt;sup>2</sup> Such a person is to be a member of the Canadian Association of Heritage Professionals (CAHP) and have experience in Heritage Conservation Districts.

<sup>&</sup>lt;sup>3</sup> A Stage 1 archaeological assessment for the entire Downtown Lindsay should be considered by the City to help implement the Plan's policies and guidelines. Stage 2, 3 or 4 archaeological assessments may be required by the City for proposed works in areas identified in the Stage 1 assessment as having high archaeological potential.

• The work is carried out in accordance with the plans, specifications, documents or other information.

For projects requiring a building permit, the applicant must apply for a building permit as well as a heritage permit: the two review processes will proceed simultaneously. For projects requiring Site Plan Approval, or an amendment to the Zoning By-law or Official Plan, separate applications for these actions must also be made, for review by relevant municipal staff.

For major alterations, the City should require securities to ensure that the proposed work is carried out according to the requirements and conditions of the application for alteration. For municipal works, the City should ensure that contractors have sufficient insurance to cover any damage. The City should consider establishing a committee comprised of the City planning and heritage staff, the Chief Building Official and representatives of the relevant City Departments, to monitor the execution of the application of alteration.

#### 8.3.3 What Should Applicants do to Prepare for an Application?

To make the process as smooth as possible for all concerned, applicants should do some background research. Suggested actions include the following:

- Become familiar with the HCD Plan objectives, policies and guidelines;
- Review the property description in the inventory and evaluation attached to this Plan, noting the building features and heritage attributes outlined in this Plan;
- Become familiar with standard principles and practices for heritage conservation work, as found in the Ontario Heritage Tool Kit and the federal Standards and Guidelines for the Conservation of Historic Places in Canada (2<sup>nd</sup> ed or as superseded).
- Collect any available documentary research on the history of the property;
- Think of the ways in which the subject property fits within the streetscape and how the proposed work can be integrated; and
- Arrange a meeting with heritage planning staff to preview the application prior to submission.

## APPENDICES

## A. Monitoring the Plan's Effectiveness

With a number of properties and a predominantly mixed-use character, the District will have a number of changes over time. Since this District will be one of the first to be designated within the City of Kawartha Lakes, it is important for the City, as well as for local property owners and tenants, to see the ways in which change has been managed following designation, and to rectify any problems with the conservation and regulatory processes. Therefore, it is recommended that a monitoring program be put in place subsequent to the passage of the designating by-law, containing:

- Tracking of building permit applications applied for and granted, by type, completeness and location;
- Tracking of applications for Site Plan Control, or amendments to the Zoning By-law or Official Plan applied for and granted, by type, completeness and location;
- Recording number of applications for all types of permits delegated to staff for review, and those reviewed by Heritage Victoria;
- Average time required to review and process heritage permit applications; and
- Comments received from the public, City staff and Council regarding conservation and regulation within the District.

City heritage staff will be responsible for monitoring the implementation process. It is suggested that the monitoring process be undertaken on an annual basis.

In the longer term, consideration should be given to reviewing the HCD Plan policies and guidelines only as necessary to reflect any changes in municipal or Provincial heritage policy, or in response to changes in procedures or functions within the City of Kawartha Lakes.

### B. Risk Management Strategies

Although there is little likelihood of a major fire or natural disaster causing extensive damage to a large number of properties within the district, it is prudent for the municipality to have disaster management plans available should those events occur. At a smaller scale, loss of individual properties requires redevelopment that respects the district's heritage character. Using the policies and guidelines of the District Plan, the rebuilding process can be assured of doing so.

The process for preparing for, and dealing with, both natural and humanmade disasters has been addressed at an international level. The International Centre for the Study of the Preservation and Restoration of Cultural Property (ICCROM) published a document that provides a framework for producing a local emergency response process. Even though directed at World Heritage Sites, the 1998 publication entitled "Risk Preparedness: A Management Manual for World Cultural Heritage" has principles and practices that are applicable to municipalities. General guidelines applicable to Old Sydenham are found below and include those for advance planning, for responses during an emergency, and for the recovery period afterwards.

Guidelines for advance planning include the following:

#### Documentation of existing heritage resources

- Identification of cultural resources within the HCDs that would require special care in an emergency (e.g. architectural details, cultural landscape elements);
- Evaluation of cultural resources to determine heritage attributes (if not already undertaken);
- As-found documentation of cultural resources (buildings, landscapes, archaeological sites) sufficient to allow reconstruction or replacement;
- For built heritage resources, ongoing provision of information to technical professionals (e.g. architects, engineers, skilled trades) in traditional techniques of construction useful in reconstruction or replacement; and
- In the case of built heritage resources and cultural landscapes damaged in a disaster, documentation of the response (e.g. repair/reconstruction/replacement) and recording of lessons learned.

#### **Risk Analysis**

- Determination of the types of threats most likely to affect the cultural heritage resources within the HCDs (hazards), the degree of threat (vulnerability) and the resulting level of risk (hazard vulnerability);
- Identification of the portions of properties that would be most vulnerable to damage, and making recommendations for reducing potential damage;
- Assessment of municipal services, including public and private building substructures, that could be vulnerable, and making recommendations for their protection;
- Identification of the most common emergencies that could be expected on properties within the HCDs, and mapping of areas having the most risk; and
- Acquisition of insurance to cover risk (public and private property), to cover all hazards to address liability for emergency response activities and post-emergency reconstruction work.

#### **Emergency Response Plans**

 Compilation of a list of qualified emergency response specialists, available for various aspects of response, including salvage/ conservation rescue (e.g. heritage architects and landscape architects, skilled trades people, project managers, materials suppliers) and keeping the list current.

#### Mitigation in Advance of Disasters

- Retrofitting of vulnerable built heritage resources (and, where possible, cultural landscapes) to add strength/cover to resist stresses (e.g. structural reinforcement, flood-proofing);
- Provision of storage space and conservation measures for moveable heritage resources in the event of an emergency (e.g. archival storage); and
- Provision of information on mitigation techniques and measures.

#### **Financial Measures**

 Provision, in the municipal budget and budgets of private property owners, of emergency funds for immediate response and for long-term repair and restoration of cultural heritage resources. The report includes guidelines for responses that will be needed during an emergency. These include:

- Creation of an emergency response team of conservation professionals whose job it is to assess and document the impacts of the disaster and to recommend/provide:
  - o Short-term measures for stabilization security and safety;
  - o Priorities for long-term repair and restoration;
  - o Assessments of instances of imminent loss and loss; and
  - o Identification of needs for further survey.

The report ends with guidelines for responses that would be suitable in the period following the disaster. These include:

- Rebuilding and reconstruction activities:
  - Understanding and application of appropriate conservation principles standards (i.e. the Parks Canada "Standards and Guidelines for the Conservation of Historic Places in Canada 2<sup>nd</sup> ed." and the policies and guidelines of the subject District Plan);
  - o Implementation of the heritage permit application process found in the District Plan;
  - o Ongoing information programs for those undertaking repair and restoration activity, based on the guidelines of the District Plan;
  - o Identifying and confirming suitable suppliers of materials and skills, using the list compiled in the emergency response plan;
  - Identifying components of damaged properties that continue to be safe to use, based on the report of the emergency response team, and including inspection of municipal serving infrastructure; and
  - o Post-disaster monitoring of the effectiveness of the response measures, and recommendations for improvements to existing emergency response guidelines.

## C. Incentive Programs

Incentives of various kinds can be effective ways of encouraging owners to maintain and enhance heritage properties. At present, however, there are no programs at either the federal or Provincial level that offer financial assistance to property owners for conservation work on heritage properties. That said, the City will continue to monitor both levels of government for any such programs and will apply for funding to support heritage conservation. There have been different types of incentives available in the past, from both the Provincial and federal governments, and these have included grants, loans and preferential tax treatment. Another common form of incentive that is popular with many property owners is a faster approval process made possible by clear definition of requirements, support by qualified public service staff, and exceptions from certain building regulations. Some of the most effective incentive programs in Ontario have included:

- A clear and efficient review process for heritage permit applications, to save time and money
- Property Tax Relief Program for improvements to heritage properties
- Façade grants
- Full use of the provisions in the Ontario Building Code that allow exceptions for heritage properties

## **D.** Consultation Process

Meetings were held on October 25th, 2016 with the Lindsay Advisory Committee and Heritage Victoria in which City staff and the consultants introduced the Heritage Conservation District Plan process and answered questions regarding the contents of such Plans and the steps involved in preparing the Plans for approval by the City.

#### Downtown Lindsay HCD Plan: November 8 workshop notes

This is a summary of the comments made at the workshop held at the Academy Theatre on November 8, 2016 from 6-9 in the evening. Comments are categorized by responses to the questions posed to participants.

#### DOWNTOWN LINDSAY 15 YEARS HENCE (NEWSPAPER HEADLINE)

Many comments were made about increased tourism and apartment living, as well as improved shopping and cultural activities.

- Beautiful downtown Lindsay: Ontario's Heritage Treasure!
  - o You can't just drive through; you want to stop
- New heritage waterfront is connected to downtown experience
- A great stop for food and beverage
- Lots of great boutique shopping
- Always great shows and entertainment when you are looking for something to do
- Magical Christmas lighting and street decorations
- Live, work and play in the downtown (with apartments and live/work space)
- New industry coming to the City of Kawartha Lakes
- Vibrant arts culture is alive
- More young people are living in the City of Kawartha Lakes
- Tourism increase seen in 2031
- Lindsay storefronts win award for heritage preservation
- Real estate market hits all-time high
- Upcoming tour of downtown churches
- Lindsay to host international heritage conservation conference
- Why so many visitors come to Lindsay
- Lindsay leads way for downtown restorations in Ontario communities

- Academy Theatre turns 140
- The newest living room in Ontario
- Downtown Lindsay fully revitalized
- Downtown Lindsay sets standard for apartment living in historic buildings

#### DISTRICT BOUNDARY

In general, those who responded wanted an expanded District, including the properties on the NE edge of the current boundary as well as the church properties just north and south of the current boundary.

- Include the first block of Kent Street East with the old mill property and the canal bank (some included the north bank and former industrial properties, and one extended the HCD further north up the canal north of York Street North)
- Add all of the properties on the east side of Lindsay Street between the canal and Russell Street (one included all of the properties on the block bounded by Lindsay, Kent E., Mill and Ridout)
- Add in the church properties at Cambridge and Peel and Russell (Anglican Church) [Note: based on subsequent meetings and discussions with Heritage Victoria, it has been agreed that the HCD boundary will remain as recommended in the draft Plan]

#### DEFINITION OF MAINTENANCE

Most defined maintenance as normal upkeep, with permits/approvals required for major exterior changes to buildings.

- Maintenance should include landscaping, repainting (within approved colour palette), replacing damaged brick to match original, repairing roofing, interior work,
- Works requiring staff approval should include façade changes (brick colour, paint schemes outside approved palette or on unpainted brick surfaces, plumbing and electrical upgrades (exterior?), signage and lighting changes
- Works requiring Council approval should include major rebuilding, additions, new cladding, alterations to window and door openings, all signage, demolition of heritage buildings

#### WHAT WILL THE DOWNTOWN LOOK LIKE IN 15 YEARS?

The comments ranged widely, but common elements were a focus on conserving and enhancing the heritage character and on improving the public realm.

- Central tree-lined boulevard down Kent Street
- Cobblestoned alleyways with awnings and shops
- Period style streetlamps
- Revitalized waterfront that has enhanced connections to the downtown
- More handicapped-accessible area
- Scooter laws
- More pedestrian-friendly elements (i.e. fountains, benches, trees/ landscaping)
- Horse facilities (water troughs, horse parking)
- · Good mix of businesses (e.g. service industries on second storey)
- Downtown character maintained
- Return to past/2 and 3 storey Victorian architecture
- Pedestrian friendly
- More trees
- Heritage colour palette for buildings
- Communication with all business owners (registry)
- Bicycle stations in alleyways
- Parking (structure?) on surface lots (?) that blends in with maximum 2-3 storey setting
- Special signage explaining heritage/history of buildings

#### WHAT MUST HAPPEN?

In general, respondents wanted to keep and enhance the existing character, with some municipal assistance (streetscape upgrades, financial incentives) and some work by private property owners.

- Incentives (grants, loans)
- Keep wide street (Kent)
- No new signage that is out of character with the downtown
- Introduce good lighting and good walkways on alleyways
- Add free Wi-Fi downtown
- Keep original architecture

- Maintain original buildings better
- Keep main building features for pre-1950 properties
- Bring Trent-Severn Waterway into better focus within the downtown
- Special signage that suits the heritage character (public and private)
- No parking meters
- Enhance green spaces
- Make better use of waterfront parkland
- Discourage incompatible signage (e.g. backlit)
- Purchase ValueMart property for public parkette (fountain, gazebo)
- Keep ornate brickwork
- Wide street boulevards
- Uninterrupted views of church steeples
- (no) aluminum siding
- Make architectural advice available
- Free parking
- Planters and decoration
- Clean up/revitalize backs of buildings
- Emphasize/celebrate alleyways
- Build multi-level parking lots in back lots that blend into the streetscape

#### WHAT SHOULD HAPPEN?

Comments ranged from specific suggestions for improvements to the public realm to more general recommendations for architectural improvements.

- Low rise buildings (3-4 storeys)
- Revisit building windows and doors
- Dedicated bike lane
- More pedestrian-friendly wide street
- Replace windows with more energy-efficient versions of original/ existing
- More public art
- Bring back the post office (to the main street)
- Expose original brick surfaces
- Keep original character

- More outdoor bistros
- More lighting on secondary/side streets
- Restore original colours or use approved colours for the building type
- New architecture
- Widen William Street sidewalk
- Have a healthy business mix (services, restaurants, shopping): refer to Business Inventory Mix from the Lindsay Downtown Revitalization Advisory Committee)
- Remove 1970s banks and rebuild original buildings
- No cars on Kent Street

CB

The following notes can be ready as supplementary to Carl's compilation of the responses, primarily focused on the definition of maintenance (vs. permit vs. council approval) workshop exercise where I joined most of the groups:

- Questions were raised about how regulations will apply to contributing vs. non-contributing buildings? Understandable that maintenance regulations could be relaxed for non-contributing.
- Suggestion that scope of maintenance work to factor into regulatory importance alongside type of maintenance work: suggested that the affected percentage of facade area would distinguish whether brick work was maintenance or major rebuilding requiring a permit or council approval.
- Concerns were raised about available city resources for permits and enforcement: hoped HCD could avoid creating delays or overly bureaucratic system that would discourage needed repairs
- Interested in resources (historical photographs, documentation) for determining historical ideal for restoration project: how can an owner find an original photo or drawing to help design features? Will this be incorporated into the HCD process or does each individual owner and maintenance project require further research later on?
- Strong support for backlit signs to be illegal
- One participant identified Port Perry as an encouraging and impressive precedent for Lindsay's HCD.



#### Downtown Lindsay HCD meetings on November 25

#### MEETING #1: CHIEF BUILDING OFFICER

The following is a summary of comments made at a meeting with Susanne Murchison, the Chief Building Official for the City of Kawartha Lakes, held at the Lindsay Service Centre (Old Town Hall) on November 25th, from 3-4 pm. Comments are categorized by the general topics covered and general order of discussion.

#### IN ATTENDANCE:

- Susanne Murchison Chief Building Official, City of Kawartha Lakes
- Debra Soule Arts, Culture and Heritage Co-ordinator, City of Kawartha Lakes
- Carl Bray Bray Heritage
- Marc Letourneau Letourneau Heritage Consulting Inc.
- Andrew Ashbury Baird Sampson Neuert Architects

#### HCD OVERVIEW AND LINDSAY PRIORITIES:

- HCD Plan can highlight ways for the CBO and Fire Marshal to use code opportunities and interpretations that suit historical buildings: creative solutions, policies and guidelines drawing from other HCD precedents and unique Lindsay downtown
- Primarily unoccupied 3rd floor apartments are major economic opportunity currently facing code limitations: require interior 2nd exit that would cut into ground floor retail area
- Accessibility opportunities and requirements: ramp access from street would cut into retail ground floor
- AODA active as voluntary precedent but not currently legislated
- Precedent in Kingston for renovation: removal of 3rd floor to create double story upper level residential above retail
- Current thresholds for requirement to add barrier free access (elevator): gutting a unit, or changing use (occupancy, i.e. Conversion from residential to office space)
- 15-17 William St N: precedent for three-story office conversion
- Alternative solutions: \$1000 application to prove sufficiency of compliance
- Fire Marshal and Chief Building Officer typically perform site visits together in preparation for handoff from construction to existing building occupancy

- Alternative structure: heavy timber, coated steel: approvable if can show evidence: cut sheets, design, etc.
- Precedents for inadequate structure amidst renovations: front facade fell off of local Kent St property last year
- No applicable special typologies or conversions that would reduce code requirements (student residences, condo vs. rental)
- Rehabilitation/restoration priorities such as moisture penetration
- York Tavern has pending facade repair proposal

#### HCD IMPLEMENTATION:

- HCD Plan gets adopted by City as enforceable: can include specific language that may be helpful for conservation
- Policy language could encourage conversion and renovation of upper floors
- Fees, financial implications: CBO can't waive fees since contrary to building code act: must remain revenue neutral
- Current policy strategy would ensure Heritage Permit required whenever Building Permit required
- Consultant team welcomes further policy and incentive recommendations: ongoing opportunities for editing and review
- CBO can build HCD district boundary into municipal GIS software/ system: HCD property automatically flagged by any applicable municipal processes
- CBO processes 1500 permits/year and HCD will be surge in heritage permits: would add specific heritage role for city official
- Training would be required for city staff: training funding available already, could also be allocated by HCD plan

#### FIRE CODE:

- Awnings: can be non-combustible depending on size or configuration
- Exits via easements between properties can be problematic for enforcement: local fire spread example via propped open doors

#### NEXT STEPS:

 Helpful for HCD plan to provide successful examples of conversions and code strategies [Note; these discussions are ongoing with City staff and BIA members]:

- Loft apartments
- Exiting and elevator schematics
- Ramp access from sidewalk:
- Stop-gap ramp vs. permanent construction
- Response to 171-183 Kent St W redevelopment proposal required prior to meeting Thursday, December 1st, 4pm

#### Meeting #2: Downtown Lindsay HCD Steering Committee

The following is a summary of comments made at a meeting of the Downtown Lindsay HCD Steering Committee, held at the Lindsay Service Centre (Old Town Hall) on November 25th, from 5-6:30pm. Comments are categorized by the general topics covered and general order of discussion.

#### IN ATTENDANCE:

- Jim Garbutt
- Anthony Polito
- Norm Price
- Carlie Arbour, Economic Development Officer Community
- Debra Soule Arts, Culture and Heritage Co-ordinator, City of Kawartha Lakes
- Carl Bray Bray Heritage
- Marc Letourneau Letourneau Heritage Consulting Inc.
- Andrew Ashbury Baird Sampson Neuert Architects

#### HCD OVERVIEW AND LINDSAY PRIORITIES:

- · Penultimate meeting prior to final draft
- Reviewed November 8 meeting and feedback
- Streetscape guidelines already adopted by council need reinforcement for focus on heritage, incentive programs and infill guidelinesRequested examples:
- Goderich example: rebuilt respectful of setting, higher rent postrehabilitation
- Port Perry example: bring back/respect original design intent and elements
- Coburg: mixed-use bank building restoration
- Unionville: outdoor room, generously furnished and planted
- Lindsay: Kent St:
- corner banks: non-contributing
- site of former post office could be future signature infill, civic statement
- Struggle to maintain, rent out and renovate upper floors:
- Common to drop ceilings to reduce heating costs... sometimes obstructing window opening

- Alteration or replacement of windows
- Flashing and cornice water penetration problems
- Permeability of blocks: laneways previously connected back to dense warren of stables, activity
- Upcoming launch of Legends & Lore: historical walking tour of downtown Lindsay
- Many good examples of conservation in Lindsay:
- Restored brick work, cornices
- Awnings, relief signage
- Deep entrance niches
- New windows with false muntins adhered to exterior of glazing: maintain fine scale texture
- Unfavourable examples:
- Overcladding
- Set backs from otherwise consistent streetwall
- Backlit signage
- Demolished historical buildings
- Goal of enhancing the streetscape study but now with legislative enforceable mandate
- · Guidelines on appropriate redevelopment and new infill
- Guidance on historical ideal to restore
- Current cascade of local interest in restoration

#### HCD BOUNDARY:

- Consultant team encouraged to examine possibility of expanding the boundary to include remainder of east side of Lindsay Street: extend easternmost edge of HCD Study boundary to continue north across Kent St E to canal edge and south across Ridout St to Russell Street
- Advantages of extending:
- important for heritage elements on east side of Lindsay Street, such as Kent Hotel (1870-80s) south of Ridout Street, also a former temporary bank after the fire (first drive-through bank teller?)
- double-siding Lindsay Street offers better protection for other side, for streetscape
- natural straight view laneway boundary line behind Lindsay St properties

#### DISADVANTAGES OF EXTENDING:

- must ensure district has cohesive character and larger district could be more complex, must be justified purely as heritage district decision
- smaller is easier to defend whereas larger is more vulnerable to appeal if seen to be trying to frustrate development
- Federal/Provincial presence: limited/no municipal jurisdiction over canal and regional bridge
- More complex boundary cutting through blocks rather than following streets: need to review property parcels

#### ALTERNATIVE OPTIONS:

- o Still protected by being "adjacent" to HCD
- Other planning tools could be used instead: could be identified as "heritage character district" in Official Plan and require Heritage Impact Assessment, as per Heritage Conservation District properties: HCD plan could recommend a broader cultural heritage study
- Comparing east side of Lindsay vs. current buildings on southwest quadrant of Queen's Square: though not currently contributing buildings, important as site of former machineworks and intend to capture future development
- Consultant team will review historical research and review extended boundary, east side of Lindsay Street would need to have historical inventory

#### HCD IMPLEMENTATION:

- HCD Plan and HCD Boundary can be implemented as separate bylaws for easier amendments
- Noted that part 4 individual building designations are stronger for conservation than broader brush of part 5 districts:
- full part 4 by-law must be repealed to demolish
- part 5 HCD can recommend also designating certain buildings under part 4
- Maintenance vs. staff approval vs. council approval: intend to require Heritage Permit for same level of changes that require building permits
- Meeting with Chief Building Official: keen for tools to enforce, also precedents from other cities
- Staff process and capacity:

- Flagged the need for separate monthly meetings for staff approvals including heritage permits: staff from various departments can address heritage properties more efficiently, recognize need for strong recommendation for these meetings
- Kingston as staff "SWAT" meeting successful precedent, especially as way to get Utilities Kingston involved
- New Policies: capacity building/tools of policy frameworks to include heritage conservation triggers, mirrors: Official Plan, zoning, secondary plans, demolition control bylaw, property standards bylaw...
- Policies:
- public realm development,
- adjacency,
- street trees are heritage attribute,
- greenspace such as pop-up parks,
- public art,
- commemoration and interpretation,
- new infill form, scale, massing and materials,
- adaptive reuse: recognize low occupancy of upper levels: major interest in examples of renovation and code strategies
- Possibility of design guidance program: local team or architect advisor on as-need basis

#### **ISSUES TO BE ADDRESSED:**

- Incentives: loans, grants, permit fees, tax holidays
- Clear process
- Promote new residences downtown
- Promote mix of businesses: gap analysis
- Scooter laws on sidewalks
- Connection to waterfront
- Integration of green technology: wind, PV, green roofs
- Parking: province says downtown needs 300 more spots therefore likely a multilevel parkade

AA

#### Advisory Committee Meeting, April 12, 2017

#### ATTENDEES:

Jim Garbutt, Darlene Alaire, Mark Ridout, Bill Bateman, Rebecca Mustard, Debra Soule, Carl Bray

The following is a summary of comments made at the Downtown Lindsay Advisory Committee Meeting held at 1:00 in the City offices.

- In the Official Plan Amendment to permit creation of HCDs, the requirement for a Heritage Impact Assessment has been amended to apply only to Listed or Part IV designated properties, as well as those within a Part V HCD. Archaeology was also mentioned.
- The current zoning downtown allows an apartment building of up to 18m. Amend the Plan text to emphasize HCD policies trumping zoning to the extent of a conflict, recommend changes to the zoning to reflect the 2-3 storey (and up to 5) recommended in the Plan, amend the Plan guidelines in section 6, new construction, accordingly
- Concerns about the impact of new development on views can be handled through a site plan agreement
- Concerns about adjacency can be handled with the definition in the new OPA
- Add text on the expected roles of the municipal heritage committee and staff, note efficiencies (i.e. not more red tape) and avoid overloading staff
- Note the important distinction between contributing and noncontributing properties and emphasize the opportunities in the latter for construction of new contributing structures, also note the different heritage permits requirements (flow chart)
- Consider preparing a summary version of the HCD Plan as a Council briefing note and a handout for the public

#### Heritage Victoria Meeting, April 12, 2017

#### ATTENDEES:

Brian Brethour, Bill Bateman, Rob Macklem, Shelly Peeken, Jim Garbutt, Debra Soule, Carl Bray

The following is a summary of comments made at the Heritage Victoria (Municipal Heritage Committee) meeting held at 2:00 in the City offices.

- Include guidelines for replacement structures (for non-contributing properties)
- Delete reference to Niagara-on-the-Lake in the commentary on other HCDs
- Reword section 2.5.3 to note predominant mixed-use character of ground floor commercial with residential above
- Section 3.4 revise definitions of contributing/non-contributing properties
- Typo section 3.5 "groups" and delete reference to "turrets"
- Section 4.1 add link for architectural styles
- Add the heritage permit flow chart after section 8.3.2 text
- Add survey form date to Appendix E
- Typo in section 1.2 replace North Dumfries with COKL
- Appendix F: add meeting dates for personal meetings
- Next steps: enabling OPA to go to Council in early May and to Council again in early July after the appeal period
- Any further Heritage Victoria comments to be submitted to Debra by May 4th, all public comments due by May 15th.

## Downtown Lindsay HCD Public Meeting/BIA Meeting, April 13, 2017

#### **ATTENDEES:**

Kathy Traill, Wim Beeuhuis, Jim Garbutt, Bill Bateman, Gord James, Pat Dunn, Isaac Bredner, Bill Coe, Janet Brock, Steve Podolsky, Melissa McFarland, Nick Dedes, John Gennaw, Sandra Falconer, Debra Soule, Carl Bray

The following is a summary of comments made at the breakfast meeting held at the Olympia Restaurant on Kent Street at 8:30 a.m.

- Concerns about an extra layer of bureaucracy can be addressed through the reduction in subjectivity in reviewing development applications within the HCD, with most work delegated to staff rather than to the Municipal Advisory Committee, clarity as to what is required (policy) and what is advisory (guidelines)
- Concerns about cost to the municipality can be addressed through the increase in tax revenue from property improvements, offsetting any municipal grant or tax holiday programs (e.g. via a Community Improvement Program); a good long-term investment by the municipality in the downtown
- Concerns about the potential role of the BIA can be addressed by having ongoing discussion within the BIA of ways to improve the downtown within the HCD and by ensuring a fair and transparent development review and approval process (aided by the HCD Plan)
- Concerns about the zoning height limit can be addressed by the HCD Plan trumping existing zoning to the extent of the conflict and by amendments to the Zoning By-law to bring it into conformity with the HCD Plan
- Questions about potential incentives for property owners to conserve and improve their properties within the HCD:
  - o Reduced zoning requirements (e.g. parking, amenity space, setbacks)
  - o Waived development fees
  - o CIP grants and loans, and tax holidays
  - o Potential for a federal tax credit for designated properties (in process)
  - Forming working groups on specific topics, with the Chief Building Official, Fire Chief, architects, contractors, for ways to convert upper floors to residential/office use, for access to low-interest loans (e.g. from Community Development Corporation)

#### Meeting with Councillor Pat O'Reilly, April 13, 2017

Councillor O'Reilly had been unable to attend the public meeting and asked for a briefing. Debra Soule and Carl Bray summarized the comments from the public meeting and from the meetings the previous day. Councillor O'Reilly appeared to be pleased by the show of support for District designation and asked to be kept informed as the Plan moves to the final report and presentation to Council.

#### **ON-LINE SURVEY**

An on-line survey of comments on District designation was sent to all property owners in the study area. There were 4 responses. There was agreement on the recommended District boundary. Several comments supported enhancements to the downtown to increase visitation and use by local residents. Façade repairs and reuse of vacant storefronts and upper storeys were two issues that were mentioned several times.