



An agency of the Government of Ontario

Un organisme du gouvernement de l'Ontario

This document was retrieved from the Ontario Heritage Act Register, which is accessible through the website of the Ontario Heritage Trust at **www.heritagetrust.on.ca.** 

Ce document est tiré du registre aux fins de la *Loi sur le patrimoine de l'Ontario*, accessible à partir du site Web de la Fiducie du patrimoine ontarien sur **www.heritagetrust.on.ca**.

Authority: Toronto East York Community Council Report No. 1, Clause No. 27,

adopted as amended, by City of Toronto Council on February 4, 5 and 6, 2003

Enacted by Council: February 7, 2003

### **CITY OF TORONTO**

### BY-LAW No. 115-2003

### To designate the South Rosedale area as a heritage conservation district.

WHEREAS City Council, at its Special Meeting of July 30, 31 and August 1, 2002, adopted Clause No. 2 of Toronto East York Community Council Report No. 9, and in so doing authorized the passing of a by-law under section 40 of the *Ontario Heritage Act* defining the South Rosedale area as an area to be examined for future designation as a heritage conservation district; and

WHEREAS City Council, at its Special Meeting of July 30, 31 and August 1, 2002, passed By-law No. 623-2002 defining the study area; and

WHEREAS a heritage study of the area was subsequently conducted;

The Council of the City of Toronto HEREBY ENACTS as follows:

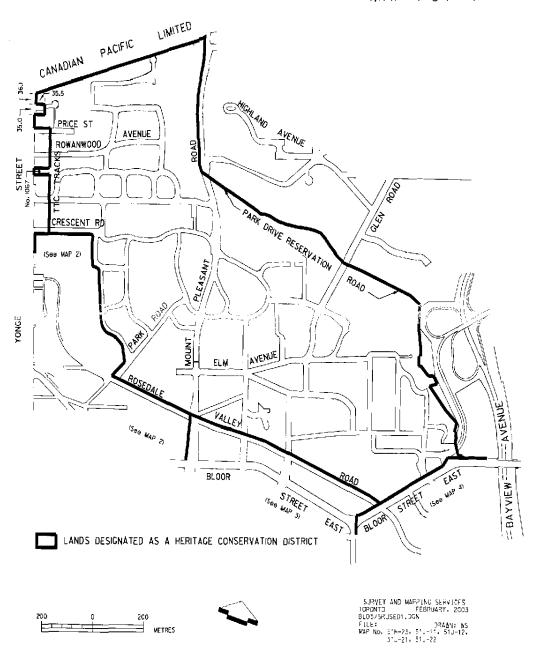
1. The areas outlined by the heavy lines shown on the maps attached to and forming part of this by-law are designated as a heritage conservation district under Part V of the Ontario Heritage Act, R.S.O. 1990, chapter O.18, as amended.

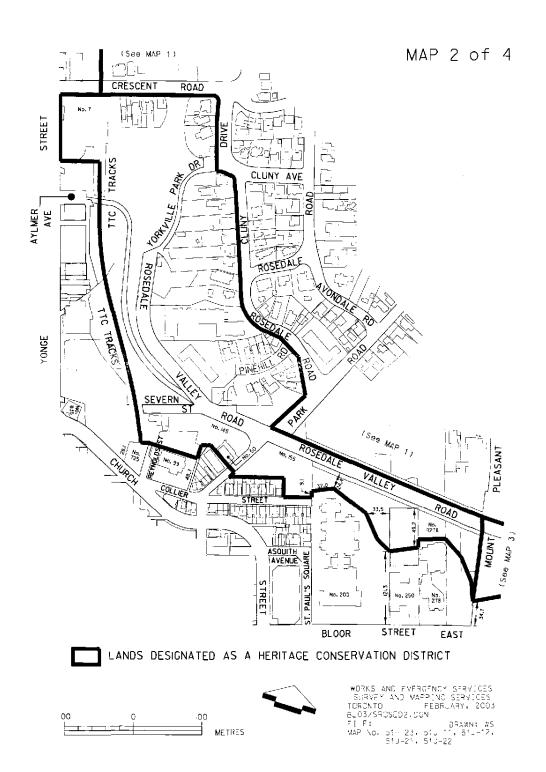
ENACTED AND PASSED this 7th day of February, A.D. 2003.

CASE OOTES, Deputy Mayor ULLI S. WATKISS City Clerk

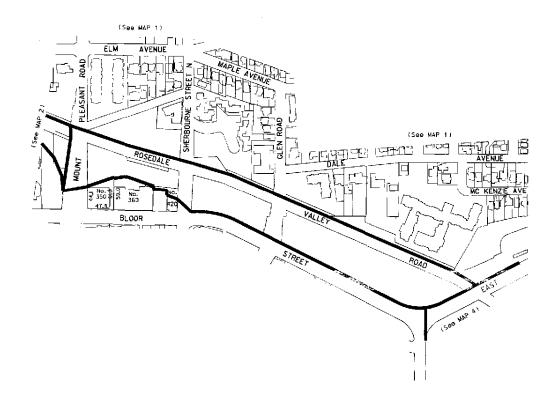
(Corporate Seal)

## MAP lof 4





# MAP 3 of 4



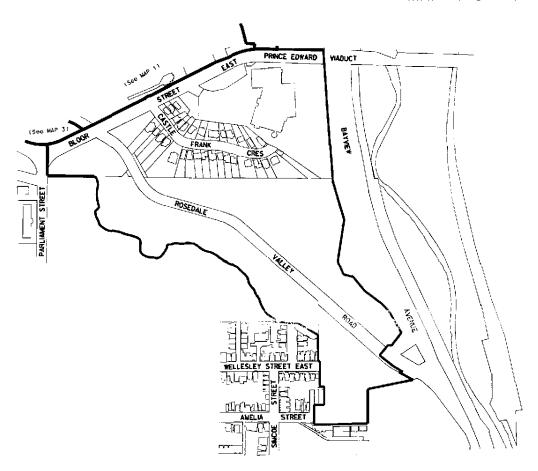
LANDS DESIGNATED AS A HERITAGE CONSERVATION DISTRICT





WDRKS AND EMERGENCY SERVICES SURVEY AND VAPPING SERVICES TURONTO -- EBHUARY - 2003 3L03/SRCSED3.DGN File: -- DAAMN: %S VAP NO. 514-23, 513-11, 511-12, 513-21, 573-22

### MAP 4 of 4



LANDS DESIGNATED AS A HERITAGE CONSERVATION DISTRICT





WORKS AND LWLYGENCY SLEVICES SURVEY AND MAPPING SERVICES TORONTO BLC3/SROSED4.DGN FILE: DRAWNI WS MAP No. 51+-25, 51,-11, 573-12.